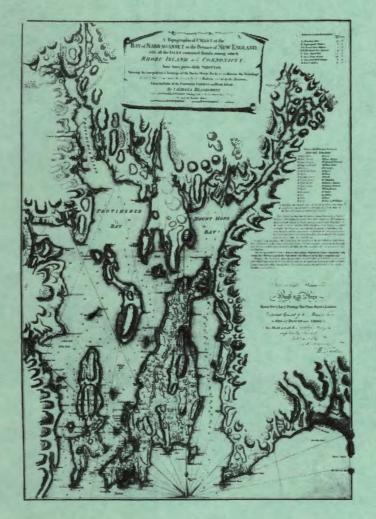
Special List No. 26



# Pre-Federal Maps in the National Archives: an Annotated List

National Archives and Records Service General Services Administration Washington: 1971 Revised 1975 Reprinted 1976 Reprinted 1981



Cover Map: Narragansett Bay, 1777. Filed in the Records of the Office of the Chief of Engineers, Record Group 77, and described in entry 201 of this special list.

Special List No. 26

# Pre-Federal Maps in the National Archives: an Annotated List

Compiled by Patrick D. McLaughlin

National Archives and Records Service General Services Administration Washington: 1971 Library of Congress Cataloging in Publication Data

United States. National Archives and Records Service. Pre-Federal maps in the National Archives.

(Special list - National Archives and Records Service ; no. 26) Includes index. Supt. of Docs. no.: GS 4.7:26/2 I. United States--Maps--Bibliography--Catalogs. 2. United States. National Archives and Records Service. I. McLaughlin, Patrick D. II. Title. III. Series: United States. National Archives and Records Service. Special list ; no. 26. Z6027.U5U62 1975 [GA405.5] 016.912'73 75-619300

### Foreword

The General Services Administration, through the National Archives and Records Service, is responsible for administering the permanently valuable noncurrent records of the Federal Government. These archival holdings, now amounting to more than 1 million cubic feet, date from the days of the First Continental Congress and consist of the basic records of the legislative, judicial, and executive branches of our Government. The Presidential libraries of Herbert Hoover, Franklin D. Roosevelt, Harry S. Truman, Dwight D. Eisenhower, John F. Kennedy, and Lyndon B. Johnson contain the papers of those Presidents and many of their associates in office. These resources document significant events in our Nation's history and are preserved because of their continuing practical use in the ordinary processes of government, for the protection of private rights, and for the research use of scholars and students.

To facilitate the use of these materials, our archivists prepare various kinds of finding aids that describe their nature and contents. The present work is one such publication. We believe that it will be of value to anyone who wishes to use the records it describes.

## Preface

Special lists are published by the National Archives and Records Service (NARS) as part of its records description program. The special list describes in detail the contents of certain important records series; that is, units of records of the same form or that deal with the same subject or activity or that are arranged serially. Its form and style are not fixed but vary according to the nature of the records to which it relates. Its distinguishing characteristic is that it goes beyond the general description contained in a record group registration statement, a preliminary inventory, or an inventory and describes records in terms of individual record items.

In addition to lists and other finding aids that relate to particular record groups, NARS issues publications that give an overall picture of materials in its custody. A new, comprehensive Guide to the National Archives of the United States and a revised and expanded Guide to Materials on Latin America in the National Archives of the United States were published in 1974. Reference information papers analyze records in the National Archives of the United States (hereafter called the Archives) on such subjects as transportation, small business, and the Middle East. Records of the Civil War are described in Guide to Federal Archives Relating to the Civil War (1962), Guide to the Archives of the Government of the Confederate States of America (1968), and Civil War Maps in the National Archives (1964); those of World War I in Handbook of Federal World War Agencies and Their Records, 1917-1921 (1943); and those of World War II in the two-volume guide Federal Records of World War II (1950-51). Genealogical records are described in Guide to Genealogical Records in the National Archives (1964). In the Archives are large quantities of audiovisual materials received from all sources: Government, private, and commercial. The Guide to the Ford Film Collection in the National Archives (1970) describes one of the largest private gift collections. The extensive body of maps and charts is described in the Guide to Cartographic Records in the National Archives (1971).

Many bodies of records of high research value have been microfilmed by NARS as a form of publication. Positive prints of these microfilm publications, many of which are described in the current *Catalog of National Archives Microfilm Publications*, are available for purchase. For other publications, see the most recent *Select List of Publications of the National Archives and Records Service*, General Information Leaflet No. 3.

> JAMES B. RHOADS Archivist of the United States

# Contents

		Page
Introduct	lion	1
Part I.	Atlases	5
	U.S. Constitution Sesquicentennial Atlas	5
	George Washington Bicentennial Atlas	6
	George Washington Atlas (Army War College)	9
	Faden Atlas of the American Revolution	10
	Wheeler Atlas	13
Part II.	Maps Encompassing Two or More Colonies or States	15
Part III.	Maps of Areas Within Individual Colonies or States	25
	Connecticut	25
	Delaware	25
	District of Columbia	25
	Florida	26
	Georgia	28
	Louisiana	29
	Maine	29
	Massachusetts	30
	New Hampshire	30
	New Jersey	30
	New York	32
	North Carolina	36
	Ohio	36
	Pennsylvania	37
	Rhode Island	39
	South Carolina	39
	Vermont	41
	Virginia	41
Index		43

# Illustrations

A Plan of Boston, 1775	facing page 5
Pensacola, Fla., 1780	facing page 15
Sandy Hook, N.J., 1778	facing page 43

## Introduction

A basic function of the National Archives and Records Service (NARS) is to maintain the permanently valuable noncurrent records of the Federal Government. By implication these records should be dated after 1787, but in fact a significant amount of material from the pre-Federal period of American history is also among NARS holdings, including a number of early maps.

Most of the relatively accurate maps and charts of areas in North America at the time of the American Revolution had been compiled by the British, largely in response to the needs of commercial navigation and the requirements of the long series of military campaigns conducted against the French during the 17th and 18th centuries in the struggle for mastery of the continent. Prominent among these documents were the coast charts of *The English Pilot*, a massive work compiled by various individuals and published in more than 30 editions during the period 1671-1784; the charts of *The Atlantic Neptune*, compiled under the direction of Joseph Frederick Wallet des Barres from 1763 to 1774 and published in 1779; Henry Popple's *Map of the British Empire in America*, published in 1733; and the numerous American atlases assembled and published during the late 18th century by Thomas Jefferys and his successor, William Faden, from the best available works by contemporary surveyors and cartographers of all nations.

Significant mapping was also accomplished before and during the Revolution by several native Americans and a number of Englishmen and other Europeans who had settled permanently in the Colonies. Some notable examples are Capt. Cyprian Southack's *The New England Coasting Pilot..., 1719-33; the Map of the most Inhabited Part of Virginia containing the whole Province of Maryland...* by Joshua Fry and Peter Jefferson, first published in 1754; Lewis Evans' *Map of the Middle British Colonies in North America, 1755; John Mitchell's A Map of the British and French dominions in North America..., 1755* (which played an important role in the boundary negotiations between the United States and Great Britain following the Revolution); and the extensive military mapping executed during the war by General Washington's engineers under the direction of Thomas Hutchins, Robert Erskine, and Simeon DeWitt.

Copies of many of the maps cited above, either in the original printing or in facsimile form, are among the records in the custody of the Cartographic Archives Division of NARS. Much of this material was accumulated in the 19th century by the Army's Corps of Engineers and the Corps of Topographical Engineers (a separate unit in existence from 1838 to 1863) while they were exploring and mapping new territories; planning and surveying roads, canals, and other civil engineering works; and designing and constructing fortifications. These activities necessitated producing and accumulating cartographic aids in the form of maps, sketches, and construction drawings which are now filed with the Headquarters (or Civil Works) Map File and the Fortifications Map File in Record Group 77.

Other important early maps in this list were acquired by American diplomatic representatives during negotiations with Great Britain regarding the United States-Canadian boundary following the Revolution. For their own information and for use as evidence in support of U.S. claims, the American commissioners gathered copies of the best available maps covering areas in North America occupied by Canada and the newly independent United States. Some of these maps have survived and are now among Records of Boundary and Claims Commissions and Arbitrations, Record Group 76.

#### INTRODUCTION

A third major group of maps described includes items filed among the papers in Records of the Continental and Confederation Congresses and the Constitutional Convention, Record Group 360. Particularly noteworthy are maps by Thomas Hutchins, Simeon DeWitt, and Bernard Romans. Also included in Papers of the Continental Congress (PCC), RG 360, are several undated plans of unidentified forts by unidentified compilers. These plans are not described in this list but are filed in PCC item 60 (p. 421, 423, 425, 427, 429, and 430) and item 157, volume I (p. 328).

The documents described in this special list include maps in the custody of NARS that can reasonably be identified as having originated during or before 1790, as being copies or facsimiles of maps from that period, or as later maps that portray areas or events during the period. The list describes many historically significant items that can, in a real sense, be considered the foundation upon which the vast Federal mapping program was subsequently built. Every new map draws heavily upon the concepts, data, and techniques established by its cartographic forebears, and the training of the early Federal mapmakers was grounded firmly in the French and British traditions of surveying and cartography.

The researcher in the history of American mapping in the colonial and Revolutionary periods will also find particularly rich resources available in the Geography and Map Division of the Library of Congress, the New-York Historical Society, the John Carter Brown Library at Brown University, the American Philosophical Society in Philadelphia, the William L. Clements Library at the University of Michigan, the Newberry Library in Chicago, and in various State and municipal depositories. In London, the Public Record Office and the map room of the British Museum also offer pertinent resources.

This list is divided into three parts. Part I lists the maps in five special atlases. The Faden and George Washington Bicentennial atlases are bound; the Wheeler, U.S. Constitution Sesquicentennial, and George Washington (Army War College) atlases are composed of loose sheets. Part II lists maps covering the entire United States or encompassing two or more Colonies or States, in chronological order. Part III contains maps relating to specific Colonies or States, listed alphabetically by name of State and thereunder chronologically. For convenience in indicating the geographical coverage of some sheets, reference has been made to the District of Columbia and States of the United States as they now exist.

Dates cited in the chronological sequences of parts II and III are, in most cases, dates the maps were compiled or published; a few items are listed under the date of an original survey or of an event depicted although the map, or an edition thereof, was published at a later date. Original titles, punctuation, and spelling have been retained, with three exceptions: superscript letters have not been used, the archaic letters "f" for "s" and "v" for "u" have not been used, and long titles have been shortened. Where several editions or variations of a map are listed consecutively, titles and other data for subsequent maps are the same as for the first map unless noted. Information enclosed in brackets has been supplied by the compiler.

The approximate scale of each item described is indicated if it can be determined from the map; dimensions, stated in inches, are from edge to edge, with the vertical dimension first. Compilation and publication data are provided in most cases on the maps themselves and are given as shown on the map. Insets and annotations are noted.

#### INTRODUCTION

Each map or series of maps is identified as part of either the Reference Collection in the Cartographic Archives Division or one of the following record groups:

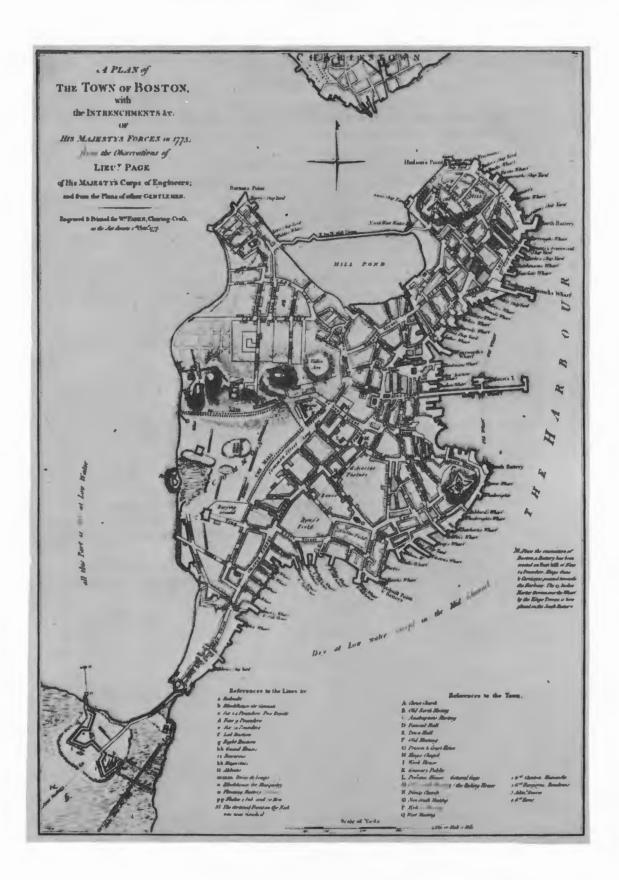
Records of the Bureau of the Census, Record Group 29 Records of the Bureau of Land Management, Record Group 49 Records of the Bureau of Indian Affairs, Record Group 75 Records of Boundary and Claims Commissions and Arbitrations, Record Group 76 Records of the Office of the Chief of Engineers, Record Group 77 Records of the National Park Service, Record Group 79 Records of the Office of the Quartermaster General, Record Group 92 Records of Minor Congressional Commissions, Record Group 148 Records of the War Department General and Special Staffs, Record Group 165 Records of the United States House of Representatives, Record Group 233 Records of the Supreme Court of the United States, Record Group 267 Records of the Continental and Confederation Congresses and the Constitutional Convention, Record Group 360

Individual file numbers are also indicated for most maps. The Records of the Office of the Chief of Engineers, Record Group 77, include three principal types of file numbers: an alpha-numeric designation for items from the Headquarters Map File, drawer and sheet numbers for items from the Fortifications Map File, and the letters WDMC followed by a geographical file number for items from the War Department Map Collection.

With the exception of a few items covered by copyright, photoreproductions of the maps described can be furnished for a fee. Requests for information should be addressed to the Cartographic Archives Division, National Archives (GSA), Washington, DC 20408.

This special list has been revised to include entries for 94 maps and charts not described in the 1971 edition. Five of the original entries were deleted as falling outside the chronological criteria of the list.

The compiler gratefully acknowledges the work of John Butler, George Chalou, Gary Morgan, and Howard Wehmann in locating the newly added maps and bringing them to his attention.



Boston, Mass., 1775. Filed in the Records of the Office of the Chief of Engineers, Record Group 77, as part of the Faden Atlas, and described in entry 125.

### Part I. Atlases

#### U.S. CONSTITUTION SESQUICENTENNIAL ATLAS

1. U.S. Constitution Sesquicentennial Atlas.

During the period 1936-39 the Geological Survey printed a series of facsimiles of early maps of the United States and the Thirteen Original Colonies for distribution in atlas form by the U.S. Constitution Sesquicentennial Commission. These maps were drawn at varying scales. In the facsimile series, most maps were reduced considerably, and each was printed on a uniform 26- by 20-inch sheet. A set of the maps is filed in Records of Minor Congressional Commissions, Record Group 148.

Listed below are the map titles as they appear on the 19 facsimile sheets, usually followed by shortened titles (appearing in quotations) of the original maps.

- 1(1). Connecticut at the time of the Ratification of the Constitution, from a 1780 original in the Library of Congress at Washington.
   "Connecticut, and Parts Adjacent [by Bernard Romans, 1777] at Amsterdam."
- 1(2). Delaware at the time of the Ratification of the Constitution, from a 1787 original in the Library of Congress at Washington. "This Map of the Peninsula Between Delaware and Chesopeak Bays...by John Churchman."
- 1(3). Georgia at the time of the Ratification of the Constitution from an original map in the Library of Congress at Washington. "A General Map of the Southern British Colonies in America...by B. Romans, 1776." [Two insets.]
- 1(4). Maryland at the time of the Ratification of the Constitution, from 1780 and 1794 originals in the Library of Congress at Washington. "Map of the State of Maryland ... by Dennis Griffith, June 20, 1794." [One inset.]
- 1(5). Massachusetts (without the District of Maine) at the time of the Ratification of the

Constitution, from original maps in the Library of Congress at Washington. "A Map of the Most Inhabited Part of New England ... 1774." [Two insets.]

- 1(6). Massachusetts (eastern part; i.e., the District of Maine) at the time of the Ratification of the Constitution, from original maps in the Library of Congress, Washington, including one based upon a Mitchell map owned and used by John Jay, first Chief Justice of the United States. "Extract from a Map of the British & French Dominions in North America by Jno. [John] Mitchell ... 1775." [Two insets.]
- 1(7). New Hampshire at the time of the Ratification of the Constitution, from a 1784 original in the Library of Congress at Washington. "An Accurate Map of the State and Province of New Hampshire ... by Col. Blanchard and the Rev. Mr. [John] Langdon." [One inset.]
- 1(8). New Jersey at the time of the Ratification of the Constitution, from an original map in the Library of Congress at Washington. "The Province of New Jersey ... Second edition ... 1778."
- 1(9). New York at the time of the Ratification of the Constitution, from 1776 and 1787 originals in the Library of Congress at Washington. "A Map of the Province of New York ... 1776."
- 1(10). North Carolina (eastern part, without Tennessee) at the time of the Ratification of the Constitution, from an original map in the Library of Congress at Washington. "Map of North & South Carolina." [1787.]
- 1(11). North Carolina (western part; i.e., Tennessee) at the time of the Ratification of the Constitution, from 1788 and 1794 maps in the Library of Congress at Washington. "A Map of the Tennessee Government." [Inset: "A Map of the United States."]

- 1(12). Pennsylvania at the time of the Ratification of the Constitution, from an original map in the Library of Congress at Washington. "Map of Pennsylvania." [1787.]
- 1(13). Rhode Island and Providence Plantations at the time of the Ratification of the Constitution, from 1777 and 1795 originals in the Library of Congress at Washington. "Chart of Bay of Narraganset." [1777. Inset: "The State of Rhode Island."]
- 1(14). South Carolina at the time of the Ratification of the Constitution, from 1780 and 1802 originals in the Library of Congress at Washington. "A Map of South Carolina." [1780.]
- 1(15). Virginia (eastern part, including West Virginia) at the time of the Ratification of the Constitution, from original 1787 and 1775 maps in the Library of Congress at Washington, one made by Thomas Jefferson, the other by his father [Peter Jefferson]. "A Map... of Virginia, Maryland, Delaware and Pennsylvania." [1787.] "A Map... of Virginia." [1775.]
- 1(16). Virginia (western part; i.e., Kentucky) at the time of the Ratification of the Constitution, from 1784 and 1789 maps in the Library of Congress at Washington. "Map of Kentucke."
- 1(17). The United States of America showing the boundaries fixed in 1782 five years before the Ratification of the Constitution, from a contemporary copy of Benjamin Franklin's red-line Mitchell map identified in Spain by the Library of Congress at Washington.
- 1(18). Inauguration of Gen. George Washington as the first President of the United States of America. Plan of the city of New York; George Washington's Route and Itinerary. John Adams' Route and Itinerary.
- 1(19). The United States of America at the time of the Ratification of the Constitution, from original maps in the American Geographical Society of New York and the Library of Congress at Washington. "Map of the United States of America." [1783.]

#### GEORGE WASHINGTON BICENTENNIAL ATLAS

2. George Washington Bicentennial Atlas.

In 1932 the George Washington Bicentennial Commission published an atlas containing 85 maps on 50 plates, "including twenty-eight made by George Washington, seven used and annotated by him, and forty-two new maps concerning his activities in peace and war and his place in history." Dimensions vary. A copy of this atlas is filed in Records of Minor Congressional Commissions, Record Group 148.

Listed below are titles and descriptions of the 85 maps as they appear on the 50 plates.

- 2(1). General map of George Washington's principal routes of travel, with insert map of his sea voyage to Barbados in 1751-2.
- 2(2). Mount Vernon. George Washington's own map of all his farms, drawn in 1793.
- 2(3). Mount Vernon. The River Farm in 1766 (upper); plan of Lawrence Washington's turnip field in 1748 (lower left); sketch of part of the estate near the Mansion House and Little Hunting Creek about 1747 (lower right). All three maps were made by George Washington.
- 2(4). Mount Vernon. The Dogue Run farm as mapped by George Washington in 1799.
- 2(5). Mount Vernon. The Union Farm (left); the field and stream near the Potomac River and Little Hunting Creek about 1747 (right). Both maps were made by George Washington.
- 2(6). Mount Vernon. Roads leading to the Ferry Landing in 1790 (upper); the "Chappel Land" between Accotink Creek and Piney Run (lower left); the roads from Mount Vernon to Pohick Church and to Cameron at some time after 1790 (lower right). All three maps were made by George Washington.
- 2(7). Mount Vernon. The Mansion House Grounds. The upper middle map is a facsimile of one made by George Washington about 1784. The other three maps were made by Samuel Vaughan in 1781, when he was

corresponding with Washington about the landscape gardening of the place.

- 2(8). Wakefield or Bridges Creek, Westmoreland County, Virginia, where George Washington was born. The upper map is thought to have been made by George Washington in 1747. The lower map is a modern one showing the locations of the birthplace and burial place in relation to Pope's Creek, Bridges Creek, and the Potomac River.
- 2(9). Washington's Boyhood Home. Part of Rappahannock Farm, or Ferry Farm, or Pine Grove. The words upon the map in George Washington's handwriting are taken from his survey notes of September 13, 1771. The insert map shows the relation of the land mapped by Washington to Fredericksburg, Falmouth, Deep Run, and Little Falls Run [Va.].
- 2(10). Bath or Warm Springs, now Berkeley Springs, West Virginia, showing lots 58 and 59 upon which George Washington built a house; the indenture under which he bought the land. The map was not drawn by Washington.
- 2(11). George Washington's sketch map of the country he traversed in 1753-4 between Cumberland, Maryland, and Fort LeBoeuf, near Waterford, Pennsylvania.
- 2(12). George Washington's own maps of Fort Cumberland, now Cumberland, Maryland, made about 1758 (upper), and of Boston and Cambridge, Massachusetts, made about 1775 (lower).
- 2(13). Fort Loudoun at Winchester, Virginia, drawn by George Washington about 1756 (upper); his plan for a line of march in a forest country in 1758 (lower).
- 2(14). Robert Erskine's map of New Jersey in 1777, delineated for the use of George Washington by him in sixteen places.
- 2(15). Part of James Broom's map of the battlefield of the Brandywine [Pa.], made in 1777 and annotated by George Washington in twelve places.

- 2(16). The attack upon Fort Mifflin [Pa.] on the Delaware River, October 9, 1777 (upper); the redoubts near Philadelphia in 1778 (lower), both maps annotated by George Washington.
- 2(17). Stony Point and Verplanck's Point, New York, in 1779, annotated by George Washington (upper): Washington's plan of the order of battle for 1781 (lower).
- 2(18). The left-hand map was drawn by George Washington from an account sent to him by General Edward Hand on March 31, 1779, and shows an area on the Susquehanna River in southern New York and northern Pennsylvania. The right-hand map is a modern one, showing localities where George Washington did surveying.
- 2(19). George Washington's survey of the site of Belhaven (Alexandria), Virginia, about 1748 (upper); his plan of the town, believed to have been drawn a year later (lower).
- 2(20). Two simple land surveys made by George Washington on November 17, 1750 (left), and April 3, 1751 (right).
- 2(21). Two complex surveys, George Washington's land on Four Mile Run, surveyed in April, 1799 (left); a tract on the Potomac near Pawpaw, West Virginia, surveyed in April, 1751 (right).
- 2(22). The Potomac River near Harpers Ferry [W. Va.] with George Washington's comments on its navigability, 1754 (upper); a tract at the mouth of the Little Kanawha, West Virginia, 1773 (lower). Washington made the upper map and annotated the lower one.
- 2(23). George Washington's own map of his lands on the Great Kanawha River, West Virginia, drawn from surveys by William Crawford, Samuel Lewis, and John Floyd, between 1771 and 1774. [Map on two pages.]
- 2(24). Three tracts of Washington's land on the Ohio River in West Virginia between the mouths of the Great and Little Kanawha Rivers. Map drawn by George Washington in 1787.

- 2(25). Parts of Maryland, Pennsylvania, and West Virginia, to illustrate plans for water transportation from the Atlantic seaboard to the Mississippi Valley. The upper map, attributed to George Washington, is here proved by his own annotation of the lower map to have been drawn by Normand Bruce in 1784.
- 2(26). New England, showing George Washington's journeys in red.
- 2(27). New York State, showing in red the places visited by George Washington.
- 2(28). New Jersey, showing in red the places visited by George Washington.
- 2(29). Pennsylvania, showing in red the places visited by George Washington and the routes of his journeys to Fort LeBoeuf in 1753, with [Gen. Edward] Braddock in 1755, and with [Gen. John] Forbes in 1758.
- 2(30). Maryland and Delaware, showing in red the places visited by George Washington.
- 2(31). West Virginia and Ohio, showing in red the places visited by George Washington and the routes of his Ohio River journey in 1770, and his journey across West Virginia in 1784.
- 2(32). The region of the lower Potomac, showing in red Mount Vernon and the places visited by George Washington.
- 2(33). Virginia, showing in red the places visited by George Washington.
- 2(34). North Carolina, South Carolina, and Georgia, showing in red the places visited by George Washington; the insert map gives the route of his whole southern tour in 1791.
- 2(35). Washington's campaign with Braddock in 1755.
- 2(36). Washington's campaign in 1776 from Brooklyn to Morristown, via White Plains, Trenton, and Princeton.
- 2(37). Washington's campaign in 1777 from Morristown to Valley Forge, via the highlands of

the Hudson, the Brandywine, and Germantown [Pa.].

- 2(38). Washington's campaign in 1778 from Valley Forge to the Hudson via Monmouth Court House [N.J.].
- 2(39). Washington's campaign in 1781 from the Hudson to Yorktown.
- 2(40). John Trumbull's map of the siege of Boston, made at Washington's direction and sent by him to Congress (upper); a French map of the battle of Monmouth (lower).
- 2(41). Sebastian Bauman's map of the siege of Yorktown, dedicated to Washington.
- 2(42). Cambridge and Boston, Massachusetts, showing localities associated with George Washington.
- 2(43). New York City, showing localities associated with George Washington.
- 2(44). Newburgh and New Windsor, New York (upper right), Morristown, New Jersey (upper left), Philadelphia (lower), showing localities associated with George Washington.
- 2(45). Annapolis, Maryland (upper), and Alexandria, Virginia (lower), showing localities associated with George Washington.
- 2(46). Washington, D.C., showing localities associated with George Washington; insert map on right shows the Patowmack Company's canal and locks at Great Falls, Virginia, parts of which were constructed during the period when Washington was president of the company.
- 2(47). Fredericksburg, Virginia (upper), and Williamsburg, Virginia (lower), showing localities associated with George Washington.
- 2(48). The localities in New York, Pennsylvania, Ohio, Kentucky, West Virginia, the District of Columbia, Maryland, and Virginia where George Washington owned land.

- 2(49). The world, showing features named for and statues of George Washington outside of continental United States.
- 2(50). The United States of America, showing features named for George Washington, other than streets, buildings, schools, monuments, etc.

#### GEORGE WASHINGTON ATLAS (ARMY WAR COLLEGE)

3. George Washington Atlas compiled in the Historical Section, Army War College.

A group of manuscript maps, apparently compiled in the early 1930's in the Historical Section of the Army War College, Illustrating George Washington's travels and campaigns during the French and Indian War and the Revolutionary War. The group includes two separate series; they are identified for this listing as series A and series B but are given consecutive subnumbers under entry 3. Series B apparently was compiled in connection with the establishment of the Shenandoah National Park in Virginia.

#### Series A

3(1). Washington's Journey to Fort LeBoeuf, 1753.

1 inch to 25 miles. 18 x 13.

- 3(2&3). The file does not include sheets numbered 2 and 3.
- 3(4). Untitled map of Boston and vicinity showing fortified lines.
   1 inch to 1 mile. 11½ x 13.
- 3(5). Untitled map of the lower Hudson River from New York City to Fort Washington.
  1 inch to approx. 1½ miles. 12½ x 5½.
- 3(6). Battle of Long Island, 1776. Shows positions and movements of the opposing forces. 1 inch to 1 mile. 11½ x 15.

3(7). Untitled panel of two maps of the battlefield at White Plains, N.Y.

Map 1 shows the opposing forces on October 28, 1776; map 2 shows them on October 29, 1776. 1 inch to approx. 3,000 feet. 9 x 12.

- 3(8). Retreat Across New Jersey, 1776. Shows routes of Washington, Sullivan, and Lee from New York to Pennsylvania. 1 inch to approx. 12 miles. 14½ x 13.
- 3(9). Untitled map of the Delaware River in the vicinity of Trenton, N.J.
   Shows towns and roads in the area.
   1 inch to approx. 2½ miles. 10 x 11.
- 3(10). Brandywine, [Pa.]. Shows towns, roads, and movements of the opposing forces at the Battle of Brandywine. 1 inch to approx. 1 mile. 9½ x 9½.
- 3(11). Germantown, [Pa.]. Shows towns, roads, and the movements of the opposing forces at the Battle of Germantown. 1 inch to approx. ½ mile. 14 x 11.
- 3(12). Monmouth, [N.J.]. Shows towns, roads, and movement of the opposing forces at the Battle of Monmouth Courthouse. 1 inch to approx. ½ mile. 9½ x 11½.
- 3(13). Stony Point, [N.Y.], 1779. Shows fortified lines around Stony Point, and the movements of General Wayne's forces. Scale not given. 13 x 11.
- 3(14). Untitled map of Charleston, S.C., and vicinity.
   Shows fortified lines around Charleston and the location of the British camp. 1 inch to approx. 4,000 feet. 12 x 15.

4.

3(15). Untitled map of the battlefield of Camden, S.C.

Shows positions and movements of the opposing forces. Scale not given.  $9 \times 9$ .

- 3(16). Operations in Virginia. Shows movements of the forces of Tarleton, Cornwallis, and Lafayette. 1 inch to approx. 15 miles. 11 x 15.
- 3(17). Siege of Yorktown.

Shows roads, fortifications, and positions of the opposing forces around Yorktown and Gloucester Point, Va. 1 inch to approx. 2,000 feet.  $13\frac{1}{2} \times 11\frac{1}{2}$ .

- 3(18). Vicinity of New York.
  - General outline map of the lower Hudson River Valley from New York City to West Point. 1 inch to 5 miles. 11 x 8½.

#### Series **B**

3(19). Sheet I. Washington's Chain of Frontier Forts.

Shows towns, colonial forts, and modern roads in the northern half of the Shenandoah Valley. Scale not indicated.  $13 \times 8$ .

- 3(20). Sheet II. A continuation of sheet I. Shows the same information for the southern half of the valley. Scale not indicated. 11 x 8.
- 3(21). Sketch No. 3. Washington's Travels, Virginia, West Virginia and Maryland. Shows colonial place names and routes in the region. Scale not indicated. 7 x 9½.
- 3(22). Sketch No. 4. Washington's Travels in Northern Virginia.

Shows colonial place names and routes in the region and the extent of the proposed Shenandoah National Park. Scale not indicated.  $12 \times 15$ .

#### FADEN ATLAS OF THE AMERICAN REVOLUTION

Faden Atlas of the American Revolution.

During and shortly after the American Revolution the British publisher, William Faden, produced a series of maps illustrating the principal Revolutionary battles and campaigns. The sheets were assembled and published as an atlas in 1793. In 1845 the New York firm of Bartlett & Welford purchased the Faden sheets and again issued them in atlas form. Among Records of the Office of the Chief of Engineers, Record Group 77, is a recently bound collection of the original published sheets, together with manuscript tracings based on two of them.

Listed below are the maps as they appear in the atlas, generally including topography, roads, and settlements in battle or campaign areas, and positions and movements of opposing forces.

4(1). A Plan of the Action at Bunker's Hill, on the 17th of June, 1775. Between His Majesty's Troops, Under the Command of Major General [William] Howe, And the American Forces.

1 inch to approx. 150 yards. 22 x 30.

4(2). A Plan of the Town of Boston, with the Intrenchments & c. of His Majesty's Forces in 1775; from the Observations of Lieut. Page of His Majesty's Corps of Engineers; and from the Plans of other Gentlemen.

1 inch to approx. 700 feet.  $22 \times 15$ .

- 4(2a). A manuscript outline tracing of the map listed as 4(2). 20 × 13.
- 4(3). Plan of the City and Environs of Quebec; with its Siege and Blockade by the Americans, from the 8th of December 1776 to the 13th of May 1776.

1 inch to 600 feet.  $22 \times 29$ .

4(4). A Plan of the Attack of Fort Sullivan, near Charles Town [Charleston] Carolina, by a Squadron of His Majesty's Ships, on the 28th of June 1776, with the Disposition of the King's Land Forces, and the Encampments and Entrenchments of the Rebels from the Drawings made on the spot.

1 inch to approx. 2,000 feet. 15 x 22.

Inset: "plan of Fort Sulivan."

4(5). A [north by east] View of the Fort on the Western end of Sulivans Island with the Disposition of His Majesty's Fleet Commanded by Commodore Sir Peter Parker...during the Attack on the 28th of June 1776 which lasted 9 hours and 40 minutes.

Scale not indicated.  $10 \times 16$ .

4(5a). To Commodore Sir Peter Parker...This View [of Sullivan's Island] is Most humbly dedicated and Presented by Lt. Colonel Thos James...July 1st 1776.

Scale not indicated.  $9 \times 23$ .

4(6). A Topographical Map of the Northn. Part of New York Island, Exhibiting the Plan of Fort Washington, now Fort Knyphausen, With the Rebels Lines to the Southward, which were forced by the Troops under the Command of the Rt. Honble. [Sir Hugh] Earl Percy on the 16th Novr. 1776...

1 inch to approx. 1,500 feet. 22 x 15.

4(7). Plan of the Operations of General Washington, against The Kings Troops in New Jersey, from the 26th of December 1776, to the 3d January 1777.

1 inch to approx. 2 miles.  $14\frac{1}{2} \times 22$ .

4(7a). A [northwest by north] View of Charles Town from on board the Bristol Commodore Sir Peter Parker... taken in Five Fathom Hole the day after the Attack upon Fort Sulivan by the Commodore & his Squadron, which Action continued 9 hours & 40 minutes.

Scale not indicated. 10 x 12.

4(8). A Plan of Part of the Provinces of Pennsylvania, and East & West New Jersey, showing the Operations of the Royal Army under the Command of their Excellancies Sir Willm Howe & Sir Henry Clinton [in 1777-78]. Scale not indicated. 22 x 29½. 4(9). Battle of Brandywine in which the Rebels were defeated, September the 11th 1777, by the Army under the Command of General Sr. Willm. Howe.

1 inch to approx. 12,000 feet. 29 x 22.

- 4(10). British Camp at Trudruffin [Pa.] from the 18th to the 21st of September 1777 with the Attack made by Major General [Charles] Grey against the Rebels near White Horse Tavern [Pa.] on the 20th of September. 1 inch to approx. ½ mile. 15 x 22.
- 4(11). The Course of Delaware River from Philadelphia to Chester [Pa.] with the several Forts and Stackadoes raised by the Americans, and the Attacks made by His Majesty's Land and Sea Forces.

1 inch to approx. ½ mile. 22 x 29½. Inset: "plan of Fort Mifflin on Mud Island."

4(12). A Plan of the City and Environs of Philadelphia, with the Works and Encampments of His Majesty's Forces, under the Command of Lieutenant General Sir William Howe K. B.

1 inch to approx.  $\frac{1}{4}$  mile. 29 x 22.

- 4(13). Sketch of the Surprise of Germantown, by the American Forces commanded by General Washington, October 4th 1777; by J. Hills.
  1 inch to approx. 1,800 feet. 22 x 29.
- 4(14). A Map of the Country in which the Army under Lt. General [John] Burgoyne acted in the Campaign of 1777, shewing the Marches of the Army & the Places of the principal Actions.

1 inch to approx. 10 miles.

4(15). Plan of the Action at Huberton [Vt.] under Brigadier Genl. [Simon] Frazer supported by Major Genl. [Friedrich von] Riedesel, on the 7th of July 1777.

1 inch to 200 paces. 141/2 x 22.

4(16). Position of the Detachment under Lieut. Col. Baum, at Walmscock near Bennington [Vt.] Shewing the Attacks of the Enemy on the 16th August 1777.

1 inch to 200 paces.  $14 \times 22$ .

- 4(17). Plan of the Encampment and Position of the Army under His Excelly. Lt. General Burgoyne at Swords House on Hudson's River near Stillwater [N.Y.].
  1 inch to 400 yards. 14½ x 22.
- 4(18). Plan of the Encampment and Position of the Army under His Excelly. General Burgoyne at Braemus Heights on Hudson's River near Still water.

1 inch to 400 yards.  $15\frac{1}{2} \times 22$ .

- 4(19). Plan of the Position which the Army under Lt. Genl. Burgoine took at Saratoga on the 10th of September 1777, and in which it remained till the Convention was signed.
  1 inch to approx. 300 yards. 15 x 22.
- 4(20). Plan of the Attack of the Forts Clinton & Montgomery [N.Y.], upon Hudsons River which were stormed by His Majestys Forces under the Command of Sir Henry Clinton K. B. on the 6th of Octr. 1777.

1 inch to approx. 1,800 feet. 29½ x 22.

4(21). A Plan of the Surprise of Stoney Point, by A detachment of the American Army, Commanded by Brigr. Genl. [Anthony] Wayne, on the 15th July 1779.

Scale not indicated.  $22 \times 29\frac{1}{2}$ .

- 4(22). Sketch of the Position of the British Forces at Elizabeth Town Point after their Return from Connecticut Farm, in the Province of East Jersey: under the Command of His Excelly. Leiutt. [Gen. Wilhelm von Knyphausen] on the 8th June 1780. 1 inch to 200 paces. 29 x 22.
- 4(23). Plan of the Siege of Savannah, with the joint Attack of the French and Americans on the 9th October 1779 In which they were defeated by his Majesty's Forces under the Command of Major Genl. Augustin Prevost, From A survey by an Officer.

1 inch to approx. 400 feet.  $22 \times 29$ .

4(24). The Marches of [Maj. Gen. Charles] Lord Cornwallis in the Southern Provinces, now States of North America; Comprehending the Two Carolinas, with Virginia and Maryland, and the Delaware Counties.

1 inch to approx. 25 miles.  $28\frac{1}{2} \times 22$ .

- 4(25). Plan of the Siege of Charlestown in South Carolina. 1 inch to approx. 1,800 feet. 15 x 22.
- 4(26). Battle of Guildford [Courthouse, N.C.], Fought on the 15th of March, 1781, [and] Plan of the Battle Fought near Camden [S.C.] August 16th 1780. Scales vary. Two maps on a single sheet. 14½ x 22.
- 4(27). Sketch of the Battle of Hobkirks Hill [S.C.], near Camden, on the 25th April, 1781. Scale not indicated. 22 x 15.
- 4(28). Sketch of the Skirmish at Petersburg [Va.], between the Royal Army under the Command of Major Genl. Phillips, and the American Army commanded by Major Genl. [von] Stewben; in which the latter were defeated April 25th 1781.
  1 inch to approx. ¼ mile. 15 x 22.
- 4(29). The Landing at Burrell's [Ferry, Va.] April 17th, 1781. 1 inch to approx. 1,800 feet. 9½ x 15.
- 4(29a). Skirmish at Richmond [Va.] Jan: 5th 1781. Scale not indicated. 9 × 15.
- 4(30). Sketch of the Action at Osburns [Va.] April 27th 1781.

1 inch to approx. ¼ mile. 9½ x 14½.

- 4(30a). Actions at Spencer's Ordinary [Va.] June 26th 1781. Scale not indicated. 10 x 15.
- 4(31). Suprize of Rebels at Hancocks House. Scale not indicated. 9½ x 15.
- 4(31a). March of the Queens Rangers. Scale not indicated. 9½ × 15.

4(32). Affair at Quintin's Bridge [N.J.], 18th March 1778.

Scale not indicated.  $9\frac{1}{2} \times 15$ .

4(32a). Ambuscade of the Indians at Kingsbridge [N.Y.], August 31st 1778. Scale not indicated. 8 x 15.

ŀ

4(33). A Plan of the Entrance of Chesapeak[e] Bay, with James and York Rivers; wherein are shewn the Respective Positions (in the beginning of October)...of the British Army Commanded by Lord Comwallis, at Gloucester and York [Town] in Virginia;...of the American and French Forces under General Washington,...and of the French Fleet under Count de Grasse.

1 inch to 4 miles.  $16 \times 20$ .

- 4(34). Plan of the Siege of York Town in Virginia. 1 inch to 1,500 feet. 13½ x 21.
- 4(35). A Plan of York Town and Gloucester, in the Province of Virginia, Shewing the Works constructed for the Defense of those Posts by the British Army...together with the Attacks and Operations of the American and French Forces.

1 inch to approx. 500 feet.  $29\frac{1}{2} \times 21\frac{1}{2}$ .

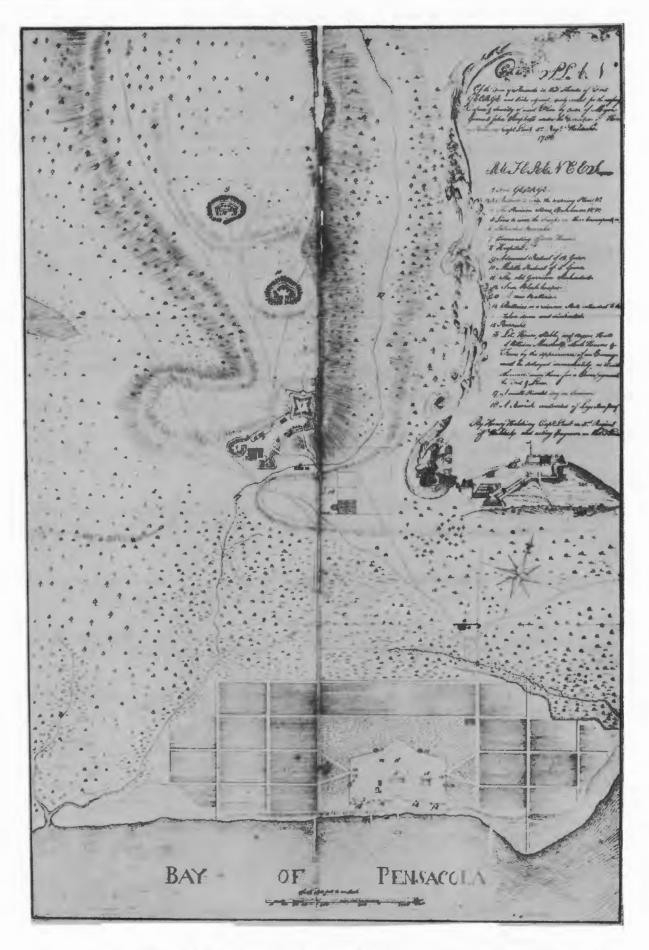
4(36). Battle of Monmouth. Manuscript tracing. 1 inch to approx. ½ mile. 11½ x 16½.

WHEELER ATLAS

5. Wheeler Atlas.

A series of maps published in Capt. George M. Wheeler, Report upon United States Geographical Surveys West of the One Hundredth Meridian, Vol. I-Geographical Report (Washington: 1889). Each is a general outline facsimile of an early map, or a section of a map, showing all or part of North America. Scales vary. Each sheet is  $9\frac{1}{2} \times 12$ . Notes accompanying maps are in the cited volume. This set of separate maps is filed in RG 77 as U.S. 488/145-153.

- 5(1). America from Ptolemaens, Edit: Romae, 1508 (sheet 145).
- 5(2). A panel including (A) a sheet titled From Map of North America by Abrahamus Ortelius, 1589, and (B) America from a Globe in Frankfurt, ca. 1520. (sheet 146).
- 5(3). North America by Zaltieri, 1566 (sheet 147).
- 5(4). North America from Purchas, 1625 (sheet 149).
- 5(5). From a Map of America by F. DeWit. Folio, Amsterdam (without date) ca. 1670 (sheet 150).
- 5(6). From a Map of North America by John Senex, FRS., 1710 (sheet 151).
- 5(7). From a Map of North America by Edward Wells, MA., 1722 (sheet 152).
- 5(8). From a Map of North America by Thomas Jefferys, 1782 (sheet 153).



Pensacola, Fla., 1780. Filed in the Records of the Office of the Chief of Engineers, Record Group 77, and described in entry 100.

# Part II. Maps Encompassing Two or More Colonies or States

The following maps of areas that overlap boundaries of Colonies or States are listed chronologically with undated maps listed first. In each entry the title is followed by facts of publication, map scale and dimensions, and a brief description, including any insets or annotations. Appearing last is the file

#### Undated

- 6. [The Ohio Country.]
  - Manuscript map by an unknown compiler. 1 inch to approx. 18 miles. 18 x 14. Shows streams in the region and a tract of land southeast of Fort Sandusky identified as "No. I County, or Shire."

RG 360: PCC, item 78, vol. 21.

#### Undated

7. No. 40 Map-Mississippi.

Manuscript map, by an unknown compiler, of the upper Mississippi River system, including the lower Ohio River. 1 inch to 40 miles.  $13 \times 16$ . Shows the northern boundary of the United States through the western Great Lakes, Rainy River, and the Lake of the Woods. Annotation: "by our mistake in the Mississippia we are looseing a vast rich country for not claiming it in time and this sketch is to give an Idea of it."

RG 360: PCC, item 60.

#### Undated

8. Untitled photocopy of a map of the Louisiana-Alabama-Mississippi region.

> Compiler unknown. Scale not indicated. 14 x 11. Annotation: "Map 8A Offered by State of Louisiana April 6, 1904. Frank H. Mortimer, Commissioner."

RG 267: Louisiana v. Mississippi, La. No. 8A.

#### Undated

 Untitled photocopy of a map of the Louisiana and Mississippi Gulf Coast.

Compiler unknown. Scale not discernible.  $11 \times 14$ . Shows settlements in

location of each map, which indicates whether it is in the Reference Collection of the Cartographic Archives Division or filed in a particular record group. Series numbers and individual file numbers are given where necessary.

> the region and some offshore soundings. Annotation: "Map No. 10A, Offered by State of Louisiana April 6, 1904. Frank H. Mortimer, Commissioner."

RG 267: Louisiana v. Mississippi, La. No. 10A.

#### Undated

 Untitled photocopy of a map of southern Louisiana and Mississippi.

> Compiler unknown. 1 inch to approx. 12 miles. 11 x 14. Shows settlements along the lower Mississippi River. Annotation: "Map No. 11A, Offered by State of Louisiana April 6, 1904. Frank H. Mortimer Commissioner."

RG 267: Louisiana v. Mississippi, La. No. 11A.

#### Various dates

11. Maps from the Private Collection of Fred G. Plummer.

A photoprocessed panel of outline renditions of five early maps of North America that are individually dated, including: (a) west coast from Alaska to California, by Thomas Jeffries, 1761; (b) Asia and North America from a Japanese map, 1740; (c) North America and Pacific Ocean, by Zaltieri, 1566; (d) Northwest region, Russian discoveries, Royal Academy of Sciences, St. Petersburg, 1741; and (e) "New Georgia," George Vancouver's map, 1792. Scales vary. 22½ x 18.

Ref. Coll.

1671

- 12. Novii Belgii, Quod nunc Novi Jorck vocatur Novae Angliae & Partis Virginae Accuratissima et Novissima Delineatio.
  - Fascimile (published in 1876 by the Office of the Chief of Engineers, U.S.

Army) of a map in Arnoldus Montanus, De Nieuwe en Onbekende Weereld, originally published in 1671 by J. Meurs. 1 inch to approx. 50 miles.  $13 \times 15$ ½. Shows location of Indian tribes and villages from Virginia to Maine. Annotation: "Facsimile of a map which is supposed to have been printed about A.D. 1635 and is now in the War Department."

- RG 77: U.S. 345/1.
- 13. [Same as preceding entry.]

Minor variant of the above map. 14 x 18. Annotation regarding its origin has been changed to indicate an original date of 1671, rather than 1635, apparently on the basis of information developed after the first facsimile printing. RG 77: U.S. 345/2.

#### 1672

 Lac Superieur et Autres Lieux ou Sont les Missions des Peres de la Compagnie de Jesus Comprises sous le nom D'Outaouacs.

> inch to 30 miles. 21 x 26. Shows the location of several missions around Lake Superior and the northern parts of Lakes Michigan and Huron. Annotation: "Facsimile of a Map made by the Jesuit Missionaries in the years 1670 and 1671 and published at Paris 1672. House of Reps. Ex Doc No 69 Sept 1st 30 Congr." RG 233: Published maps.

- Ca. 1713
- 15. A Map of the West-Indies or the Islands of America in the North Sea; with ye adjacent Countries; explaining what belongs to Spain, England, France, Holland & c. also ye Trade Winds, and ye several tracts made by ye Galeons and Flota from place to place. According to ye Newest and most Exact Observations By Herman Moll Geographer.

Published ca. 1713 by Thomas and John Bowles, London. 1 inch to 75 miles.  $25 \times 41$ . Covers the lands around the Caribbean Sea and the Gulf of Mexico, showing towns, forts, missions, Indian villages, and includes descriptive remarks on topography and economic activities. Insets: maps of Veracruz, Mex., Porto Bello, Pan., Havana, Cuba, Cartagena, Col., St. Augustine, Fla., and a view of Mexico City.

RG 76: Ser. 30, Moll Atlas, No. 10.

#### 1715

16. A New and Exact Map of the Dominions of the King of Great Britain on ye Continent of North America. Containing Newfoundland, New Scotland, New England, New York, New Jersey, Pennsylvania, Maryland, Virginia, and Carolina. According to the Newest and most Exact Observations by Herman Moll Geographer.

> Published in 1715 by Thomas and John Bowles, London. 1 inch to 50 miles.  $41 \times 25$ . Shows generalized topography, towns, and forts. Insets: scene showing beavers building a dam, with Niagara Falls in the distance; plan of Charleston, S.C.; map of North America and northern South America; and map of southeastern United States.

RG 76: Ser. 30, Moll Atlas, No. 8.

#### 1720

 A New Map of the North Parts of America claimed by France under ye Names of Louisiana, Mississippi, Canada and New France with ye Adjoyning Territories of England and Spain.

Compiled in 1720 by Herman Moll. 1 inch to approx. 110 miles.  $25 \times 31$ . Shows generalized topography, towns, forts, roads, and Indian tribes. Insets: view of the Indian fort Sasquesehanok, map of Annapolis Harbor, Md., and map of the mouths of the Mississippi and Mobile Rivers.

RG 76: Ser. 30, Moll Atlas, No. 9.

#### 1741

18. Plan [of] the Northern boundary Line of the Province of the Massachusetts Bay.

Manuscript map compiled by Richard Hazzen. Shows, in pictorial style, streams and ranges of hills and mountains crossing the Massachusetts boundary with Vermont and New Hampshire. 1 inch to 3 miles. 46 x 11.

RG 360: PCC, item 40, vol. 1.

#### 1746

 New England, New York, New Jersey and Pennsylvania. By H. Moll Geographer.

A published facsimile bearing the annotation: "Post Route Map. Supposed

date A. D. 1746." 1 inch to approx. 40 miles.  $15 \times 19$ . Shows post road north from Philadelphia to Portsmouth, Maine. Includes notes on post office locations and frequency of postal service.

Ref. Coll.

#### 1749

20. Carte D'un Voyage Fait Dans La Belle Riviere En La Nouvelle France. MDCCXLIX. Par le Reverend Pere Bonnecamps Jesuitte Mathematicien.

> A manuscript tracing of the 1749 original in the archives of the Hydrographic Service in Paris. 1 inch to approx. 15 miles.  $37 \times 40$ <sup>1/2</sup>. Covers the Ohio and upper St. Lawrence valleys and Lakes Erie and Ontario. Annotation on verso: "Rec'd thro' the Dept. of State March 7 1889 from our Legation at Paris, at the request of Lt. Col. [Wm. L.] Merrill to whom a copy hereof has been sent March 16, 1889."

RG 77: P424.

21. A Map of Pensilvania, New-Jersey, New-York, and the Three Delaware Counties.

A published facsimile of the original map by Lewis Evans. 1 inch to approx. 15 miles.  $28 \times 22\frac{1}{2}$ . Shows generalized topography, roads, and settlements. Includes notes on topography, climate, and the compilation of the map, with a table of distances between major cities.

Ref. Coll.

#### 1752

22. Carte de la Louisiane Par Le Sr. [Jean Baptiste] d'Anville. Dressee en Mai 1732. Publiee en 1752.

> Published by G[uillaume]. de la Haye, Paris. 1 inch to approx. 15 miles. 22 x 40. Shows towns, forts, and Indian villages. Inset: map of upper Louisiana. Ref. Coll.

23. North America. Performed under the Patronage of Louis Duke of Orleans, First Prince of the Blood; By the Sieur d'Anville. Greatly Improved by Mr. [S.] Bolton.

> Engraved by R. W. Seale and published in 1752 by John and Paul Knapton,

London. 1 inch to 100 miles. 37 x 34. In set: map of the Hudson's Bay-Labrador-Greenland area.

Ref. Coll.

#### 1754

24. Fort Du Quesne [Pittsburgh, Pa.] 1754.

Manuscript plan of the fort, probably compiled during the 19th century. Scale undetermined. 12½ x 19½. Annotation: "No. 3" in the upper left corner suggests the plan was part of a series.

RG 77: Dr. 145, sheet 19/1.

25. George Washington's Map, Accompanying His "Journal to the Ohio," 1754.

> Published facsimile of the original. 1 inch to approx. 18 miles.  $21\frac{1}{2} \times 17\frac{1}{2}$ . Shows forts and settlements in the region around the junction of the Allegheny and Monongahela Rivers. Includes a description of the southward advance of the French from their forts on Lake Erie to block English settlement.

Ref. Coll.

#### 1755

26. A general Map of the Middle British Colonies, in America; Viz Virginia, Maryland, Delaware, Pensilvania, New-Jersey, New-York, Connecticut, and Rhode Island: of Aquanishuonigy, the Country of the Confederate Indians; Comprehending Aquanishuonigy proper, their Place of Residence, Ohio and Tiuxsoxruntie their Deer-Hunting Countries, Couxsaxrage and Skaniadarade, their Beaver-Hunting Countries; Of the Lakes Erie, Ontario and Champlain, And of Part of New-France: Wherein is also shewn the antient and present Seats of the Indian Nations.

> A facsimile of the original which was compiled and published in 1775 by Lewis Evans. 1 inch to approx. 25 miles. 23 x 31. Shows generalized topography, roads, and settlements. Includes tables of distances between cities. Inset: map of the Illinois Country.

Ref. Coll.

#### 1756

27. Chart of the Delaware Bay From the Sea to Reedy Island.

Blueprint of a Joshua Fisher map, "Copied from the Original in the possession of the Maryland Historical Society in Baltimore, January 1891." 1 inch to 2 miles. 24 x 46½. An outline map showing soundings and shallows in the bay. RG 77: E253.

#### 1760

- A map of Canada and the North Part of Louisiana with the Adjacent Countrys.
  - Compiled and published in 1760 by Thomas Jefferys, London. 1 inch to 175 miles.  $13\frac{1}{2} \times 21\frac{1}{2}$ . Covers southern Canada and the northeastern and northcentral regions of the United States, showing generalized topography, towns, forts, and Indian tribes and villages.

RG 76: Ser. 8, No. 48.

#### Ca. 1762

29. A Map of the British and French Dominions in North America with the Roads, Distances, Limits, and Extent of the Settlements, Humbly Inscribed to the Right Honourable The Earl of Halifax, And the other Right Honourable The Lords Commissioners for Trade & Plantations, By their Lordships Most Obliged and very humble Servant Jno. Mitchell.

> Engraved by Thomas Kitchin and published by the author; second English edition, issued probably before 1762. (Publication data on this map and its variants cited below are based on Hunter Miller, Treaties and other International Acts of the United States of America, vol. 3.) 1 inch to approx. 30 miles. 54 x 77. Shows streams, generalized topography, towns, forts, roads, trails, and Indian tribes and villages. Includes textual information on the astronomical determination of various geographical locations in North America and on the sources consulted in the compilation of the map. Inset: map of Labrador-Hudson's Bay region. Annotations: faint penciled line between the highlands and a point slightly west of the northwest branch of the Connecticut River, and "X" near the north end of Ourangabena Lake.

RG 76: Ser. 27.

**30**. [Same as preceding entry.]

Second copy of the above map. Same title and information as described in entry 29. 60 x 82 (on 8 sheets).

RG 76: Ser. 27.

- **31.** [Same as preceding entry.]
  - Same title and information as described in entry 29 except publication date which was ca. 1774 (third English edition). 54 x 76 (on 8 sheets). RG 76: Ser. 27.
- 32. A Map of the British Colonies in North America with the Roads, Distances, Limits, and Extent of the Settlements, Humbly Inscribed to the Right Honourable the Earl of Halifax, and the other Right Honourable The Lords Commissioners for Trade & Plantations, By their Lordships Most Obliged, and very Humble Servant Jno. Mitchell.

Fourth English edition of entry 29, published 1775. 58½ x 85½ (on 8 sheets). Annotations: locations of several forts and missions, and the word "Barrington," at the southern tip of Nova Scotia.

RG 76: Ser. 27.

- **33**. [Same as preceding entry.]
  - Same title and information as the map cited in entry 32. 53 x 77. Annotations: "B. F. Stevens's Facsimile of the Red-Line-Map in the British Museum K118d26, the lines colourings and notes being reproduced on an uncoloured copy of the same issue of the original map, 22 June 1897"; international water boundaries and the Indian treaty line of 1763 have been overprinted.

RG 76: Ser. 27.

34. A map of the United States in North America with the Roads, Distances, Limits, and Extent of the Settlements, Humbly Inscribed to the Right Honourable The Earl of Halifax, And the other Right Honourable The Lords Commissioners of Trade & Plantations, by their Lordships Most Obliged, and very humble Servant Jno. Mitchell.

> Same information as the map cited in entry 32.  $54\frac{1}{2} \times 78$ . Annotations: boundaries between the United States and British and Spanish possessions are overprinted, the words "United States" in the title have been pasted over the original printed words "British Colonies," and the original pasteboard map jacket is annotated with the Jame "J. W. Mulligan."

This map has been identified as the one purchased by Daniel Webster from British Consul General Buchanan and as one of two maps taken to Maine in May 1842 by Jared Sparks in connection with the negotiations preceding the signing of the Webster-Ashburton Treaty.

RG 76: Ser. 13.

35. [Same as preceding entry.]

Partial sheet of the above map, identified as having once been used by Benjamin Franklin (see Hunter Miller, op. cit.). Annotations: U.S.-Canada and Quebec-Nova Scotia boundaries are overprinted; reverse side annotated "Dr. Franklin," "Dr. Franklin Eastn. boundy," and "part of United States and odd sheet."

RG 76: Ser. 29.

36. A Map of the British and French Dominions in North America, with the Roads, Distances, Limits, and Extent of the Settlements, Humbly Inscribed to the Right Honourable the Lords Commissioners for Trade & Plantations, By their Lordships Most Obliged and very humble servant Jno. Mitchell.

> Facsimile of the Mitchell map published by the Military Intelligence Division of the Army General Staff; date and edition of original unknown. Same information as map cited in entry 32.  $56 \times 74$ . Another facsimile of the Mitchell map is described in entry 1(17).

Ref. Coll.

#### 1763

 A Map of the British Dominions in North America As Settled by the late Treaty of Peace 1763.

> Author and publisher unidentified. 1 inch to approx. 150 miles.  $11 \times 15$ . Shading shows areas ceded by the French. Inset: map of southern Florida.

RG 76: Ser. 8, No. 5.

38. A New Map of the British Dominions in North America; with the Limits of the Governments annexed thereto by the later Treaty of Peace, and settled by Proclamation, October 7th, 1763.

1 inch to approx. 175 miles.  $10\frac{1}{2} \times 13$ . Shows towns, forts, and Indian tribes and villages. Annotation: "Engraved for the *History of the War* in the *Annual Register*, and to be placed at the End of the Volume for 1763." Inset: map of southern Florida.

RG 76: Ser. 8, No. 1.

#### 1764

39. A Map of the Country on the Ohio & Muskingum Rivers Shewing the Situation of the Indian Towns with Respect to the Army under the Command of Colonel Bouquet By Thos. Hutchins Asst. Engineer. [and] A Survey of that part of the Indian Country through which Colonel [Henry] Bouquet marched in 1764 By Thomas Hutchins Asst. Engineer.

> Published in 1848 by Robert Clarke & Co., Cincinnati. First map, 1 inch to approx. 40 miles. Shows forts, trails, and Indian villages in eastern Ohio. Second map, 1 inch to approx. 12 miles. Shows Bouquet's route from Fort Pitt to the Muskingum River, thence downstream. Two maps on sheet, 15 x 11½.

RG 75: No. 1378.

40. A New Map of Georgia, with Part of Carolina, Florida, and Louisiana. Drawn From Original Draughts, assisted by the most approved maps and charts. Collected by Eman[uel]: Bowen Geographer to his Majesty.

> Published in 1764 by T. Osborne, London. 1 inch to approx. 40 miles.  $17 \times 23$ . Shows roads, trails, towns, and Indian villages.

RG 77: U.S. 45.

41. Carte Reduite des Costes de la Louisiane et de la Floride.

Photocopy of a map compiled by Nicolas Bellin. 1 inch to approx. 90 miles. 11 x 14. A general map of the gulf coast region, including Florida. Inset: map of the mouths of the Mississippi River. Annotation: "Map No. 8 Offered by State of Louisiana April 6, 1904. Frank H. Mortimer, Commissioner."

RG 267: Louisiana v. Mississippi, La. No. 8.

- PRE-FEDERAL MAPS IN THE NATIONAL ARCHIVES
- 42. A Map of the Country Comprised in the State Mississippi as known in the year 1764 by Eman[uel] Bowen, Geographer.
  - Undated map apparently based on Bowen. Drawn by B. L. C. Wailes and printed by L. N. Rosenthal, Philadelphia. One inch to approx. 35 miles. 12½ x 9½. Shows roads, trails, towns, forts, and Indian villages in Mississippi and parts of Alabama, Florida, and Louisiana.

RG 267: Louisiana v. Mississippi, La. No. 6B.

#### 1765

43. Course of the River Mississippi, from the Balise to Fort Chartres; Taken on an Expedition to the Illinois, in the latter end of the year 1765. By Lt. Ross of the 34th Regiment: Improved from the Surveys of that River made by the French.

> Published in 1775 by Robert Sayer, London. 1 inch to approx. 15 miles. 46 x 21½. Shows topography, towns, forts, and Indian villages in the lower Mississippi Valley.

RG 76: Ser. 30, Jefferys Atlas, No. 26.

#### Ca. 1767

- 44. Mapa que comprehende la frontera de los Estados de S. M. en la America Septentrional, nuebamente formado Por el Capitan Dn. Nicolas de la Fora, Y el Teniente de America Dn. Jose Urrutia, sobre barias obserbaciones Astronomicas y particulares que hicieron de la Latitud en que se hallan cituados los Presidios, y sobre los mas Celectos Informes y materiales que pudieron recoger.
  - Manuscript.  $51 \times 130$  (on 14 sheets). 1 inch to approx. 18 miles. Shows mountain ranges, roads, towns, Indian villages, ranches and estates, mines, and forts in northern Mexico and the southwestern United States.
  - RG 77: Ama 38.

#### 1768

45. Map of the Frontiers of the Northern Colonies with the Boundary Line established Between them and the Indians at the Treaty held by S[ir]. Will Johnson at Ft. Stanwix in Novr. 1768.

> Published facsimile of an unidentified map. 1 inch to approx. 15 miles.

23½ x 35½. Shows forts and settlements in the eastern colonies. Inset: Indian boundary line along the lower Ohio Valley, not shown on the larger map.

Ref. Coll.

#### 1770

46. British Empire in North America with the West India Isles.

Engraved by Thomas Kitchin and published in 1770 by W[illiam]. Richardson, London. 1 inch to approx. 200 miles.  $19\frac{1}{2} \times 15$ . Shows generalized topography, towns, and Indian tribes and villages in eastern North America, Central America, and the Caribbean Sea.

RG 76: Ser. 8, No. 3.

1771

47. A New and Accurate Map of North America, Drawn from the Famous Mr. D'Anville with Improvements from the Best English Maps; and Engraved by R. W. Seale; Also the New Divisions according to the late Treaty of Peace, by Peter Bell.

> Published by Carrington Bowles, London. 1 inch to approx. 100 miles.  $21 \times 26$ . Shows topography, towns, forts, and Indian tribes and villages in eastern North America.

RG 76: Ser. 8, No. 8.

48. [Chart] Copied from a Chart of the Coast of West Florida & Louisiana by G. Gauld 1764-1771. Published by Faden in 1820 on three sheets.

A manuscript chart drawn November 30, 1842, in the Engineer Department by Lt. A. L. Eustis. Shows settlements and offshore soundings along the gulf coast from Choctawhatchee Bay to Biloxi. 1 inch to approx. 6 miles.  $16 \times 23$ .

RG 77: Dr. 81, sheet 10.

#### 1772

49. [John Stuart's map of the proposed State of Vandalia.]

Manuscript map of the region south of the Ohio River, showing boundaries of the proposed State and certain lands ceded by the Cherokees. Scale not indicated.  $12 \times 15$ .

RG 360: PCC, item 71, vol. 2.

1774

50. A Map of the most Inhabited part of New England; containing the Provinces of Massachusetts Bay and New Hampshire, with the Colonies of Connecticut and Rhode Island, Divided into Counties and Townships: The whole by Astronomical Observations.

> Compiled anonymously by John Green [Bradock Mead]. Published in 1774 by Thomas Jefferys. 1 inch to 7 miles. 43 x 40. Shows roads, forts, towns, private estates, townships, and counties. Inset: map of Boston Harbor.

RG 76: Ser. 30, Jefferys Atlas, Nos. 15 and 16.

#### 1775

51. North America & the West Indies with the opposite Coasts of Europe and Africa. [and] Chart containing the Coasts of California, New Albion, and Russian Discoveries to the North; with The Peninsula of Kamtschatka, in Asia, Opposite Thereto; and Islands, dispersed over the Pacific Ocean, To the North of the Line. [Two titles on single map.]

Published in 1775 by Sayer & Bennett, London. 1 inch to approx. 300 miles.  $21 \times 46$  (on 2 sheets). Shows major cities and the locations of Indian tribes in the American Colonies, and the tracks of numerous voyages of exploring and commercial expeditions in the Pacific Ocean. Includes tables of astronomical observations made at various sites.

RG 76: Ser. 8, No. 7.

52. North America from the French of Mr. D'Anville. Improved with The English Surveys made Since The Peace.

Published in 1775 by Sayer & Bennett, London. 1 inch to approx. 100 miles.  $21\frac{1}{2} \times 29$ . Shows mountain ranges, towns, forts, and Indian tribes and villages in eastern North America.

RG 76: Ser. 8, No. 11.

53. A Map of the Country which was the scene of operations of the Northern Army; including the Wilderness through which General [Benedict] Arnold marched to attack Quebec.

Engraved by Francis Shallus and published by C. P. Wayne, Philadelphia. 1 inch to approx. 20 miles. 11½ x 9. Shows towns and forts in New Hampshire and parts of New York, Maine, and Quebec. RG 77: WDMC, Maine No. 59.

54. Map of the Country which was the scene of Operations of the northern Army Including the Wilderness Through which Genl. Arnold marched to attack Quebec.

> Variant of the map cited in entry 53. Engraved by J. Yeager, apparently for use as an illustrative plate in a book. 1 inch to approx. 20 miles. 10 x 8.

RG 77: WDMC, Maine No. 60.

55. A Map of the most Inhabited part of Virginia containing the whole Province of Maryland with Part of Pensilvania, New Jersey and North Carolina Drawn by Joshua Fry & Peter Jefferson in 1775.

> Published by Sayer and Jefferys, London. 1 inch to approx. 10 miles. 43 x 50 (on 4 sheets). Shows generalized topography, towns, forts, and roads. RG 76: Ser. 30, Jefferys Atlas, No. 22.

56. The Coast of West Florida and Louisiana By Thomas Jefferys, Geographer to His Majesty. The Peninsula and Gulf of Florida or Channel of Bahama with the Bahama Islands, By Thos. Jefferys Geographer to His Majesty. [Two titles on single map.]

> Published in 1775 by Robert Sayer, London. 1 inch to approx. 22 miles.  $21\frac{1}{2} \times 50$  (on 2 sheets). Shows settlements, forts, and offshore soundings along the coast.

RG 76: Ser. 30, Jefferys Atlas, No. 25.

#### 1776

57. A chart of Delaware Bay and River, Containing a full and exact description of the Shores, Creeks, Harbours, Soundings, Shoals, Sands and Bearings of the most considerable Land Marks from the Capes to Philadelphia. Taken from the Original Chart Published at Philadelphia by Joshua Fisher.

> Engraved and published in 1776 by William Faden, London. 1 inch to approx. 3½ miles. 19 x 28. Shows a few soundings in the bay and settlements along the shore.

RG 77: E18.

58. A General Map of the Northern British Colonies in America, which comprehends The Province of Quebec, The Government of Newfoundland, Nova-Scotia, New-England and New-York. From the Maps Published by The Admiralty and Board of Trade, Regulated by the Astronomic and Trigonometric Observations of Major [Samuel] Holland and corrected from Governor [Thomas] Pownall's Late Map 1776.

> Published by Sayer & Bennett, London. 1 inch to approx. 60 miles. 20 x 26½. Shows generalized topography, towns, and roads.

RG 76: Ser. 8, No. 14.

59. A Map of the Middle British Colonies in North America. First published by Mr. Lewis Evans, of Philadelphia, in 1775; and since Corrected and improved, as also extended, with the addition of New England, and bordering Parts of Canada; from Actual Surveys now lying at the Board of Trade. By T. Pownall M. P. with a Topographical Description of such parts of North America as are contained in this map.

> Engraved by J[ames]. Turner and published by J. Almon, London. 1 inch to approx. 38 miles. 20½ x 33. Shows generalized topography, roads, and settlements. A table lists the names of counties and townships in several New England colonies. Inset: map of the Ohio Country. RG 76: Ser. 8, No. 53.

60. The Provinces of New York, and New Jersey; with part of Pensilvania, and the Province of Quebec. Drawn by Major Holland, Surveyor General of the Northern District of Amèrica. Corrected and Improved from the Original Materials by Govern. Pownall, Member of Parliament, 1776.

> Published by Sayer & Bennett, London. 1 inch to approx. 10 miles. 55 x 21½ (on 2 sheets). Shows topography, roads, forts, towns, and private estates. Insets: chart of the Hudson River mouth, plan of Amboy, N.J., and plan of New York City. RG 76: Ser. 8, No. 55.

61. A Topographical Map of Hudson River with the channels, Depth of Water, Rocks, Shoals, etc. and Country adjacent, from Sandy Hook New York & Bay to Fort Edward, also the communication with Canada, by Lake George & Lake Champlain, as high as Fort Chambly on Sorel River.

> Manuscript tracing of only a part of the original map, by Claude Joseph Sauthier, described in the title. 1 inch to 4 miles.  $11 \times 11$ . Shows settlements and roads in the northern New Jersey-New York Harbor area, and some soundings in the bays and rivers. The tracing apparently was made in the 1880's.

RG 77: D642/3.

62. A Chart of the Mouth of Hudson's River from Sandy Hook to New York.

Manuscript tracing, apparently made in the 1880's, of a part of "The Provinces of New York and New Jersey with part of Pennsylvania and the Province of Quebec," originally compiled by Major Holland. 1 inch to approx. 9 miles. 13½ x 10. Outline map shows soundings in New York Harbor and Raritan Bay and a few navigational sighting points around the shoreline.

RG 77: D642/5.

63. Chart of the Entrance of Hudson's River, from Sandy Hook to New York, with the Banks, Depths of Water, Sailing marks &ca.

Manuscript; annotation indicates the chart is "Supposed to be a tracing of Montresor's Map, 1776." 1 inch to approx. 1 mile.  $32 \times 25$ <sup>1</sup>%. Outline map shows soundings in New York Harbor and Raritan Bay and a few navigational sighting points around the shoreline.

RG 77: D642/7.

#### 1777

64. A New and Correct Map of North America, with the West India Islands, Divided According to the last Treaty of Peace, Concluded At Paris, 10th Feby. 1763, wherein are particularly Distinguished, The Several Provinces and Colonies which Compose The British Empire, Laid down according to the Latest Surveys, and Corrected from The Original Materials, of Govern. Pownall, Membr. of Parliament 1777.

> Published by Sayer & Bennett, London. 1 inch to approx. 80 miles. 40 x 46 (on 2 sheets). Shows towns, forts, reads,

and Indian tribes and villages. Inset: map of Gulf of California. RG 76: Ser. 8, No. 15a.

65. [Same as preceding entry.] Copy of upper half of map cited in entry 64, covering only the area from

Florida northward.

66. A Map of the Provinces of New-York and New-Jersey, with a part of Pennsylvania and the Province of Quebec, from the Topographical Observations of C[laude]. J[oseph]. Sauthier.

Published facsimile; original was engraved and published by Matthew Albert Lotter, Augsburg, Ger. 1 inch to approx. 12 miles. 43 x 31. Shows settlements, counties, and a few large private estates. Ref. Coll.

1778

67. A New Map of North America From the Latest Discoveries 1778.

Engraved for Jonathan Carver's Travels through the interior parts of North America (London, 1780). 1 inch to approx. 280 miles.  $13\frac{1}{2} \times 15$ . Shows towns and Indian tribes and villages.

RG 76: Ser. 8, No. 18.

68. A New Map of the Western Parts of Virginia, Pennsylvania, Maryland and North Carolina; Comprehending the River Ohio, and all the Rivers, which fall into it; Part of the River Mississippi, the Whole of the Illinois River, Lake Erie; Part of the Lakes Huron, Michigan &c. And all the Country bordering on these Lakes and Rivers.

> Compiled and published by Thomas Hutchins, 1778. 1 inch to approx. 20 miles.  $37 \times 44$  (on 4 sheets). Shows topography, roads, forts, settlements, and includes many descriptive notes on topography, quality of land, and wildlife.

RG 77: U.S. 6.

#### Ca. 1779

69. Carta de las Costas Reconocidas la Norueste de la California.

Undated manuscript. Compiler not identified. 1 inch to approx. 90 miles.  $23 \times 18$ . Covers coastal area from San

Francisco Bay northward to Prince William Sound, Alaska, showing landfalls by Spanish explorers during the period 1774-79.

RG 77: Ama 135.

#### 1780

70. A Map of South Carolina And a Part of Georgia containing the Whole Sea-Coast; all the Islands, Inlets, Rivers, Creeks, Parishes, Townships, Boroughs, Roads, and Bridges: As Also, Several Plantations, with their proper Boundary-Lines, their Names, and the Names of their Proprietors. Composed from Surveys Taken by the Hon. William Bull Esq. Lieutenant Governor, Captain [John] Gascoign[e], Hugh Bryan, Esq.; and William De Brahm Esqr. Surveyor General of the Southn. District of North America, Republished with considerable Additions, from the Surveys made & collected by John Stuart Esqr. His Majesty's Superintendant of Indian Affairs.

Published in 1780 by William Faden, London. 1 inch to 5 miles.  $55 \times 49$  (on 2 sheets). Shows parishes, private estates, settlements, and roads. A table lists names of principal proprietors and the location of their estates.

RG 77: U.S. 8.

#### 1781

71. Map of Kentucky by Thos. Hutchins.

Manuscript map of the area from Pennsylvania and New Jersey to the Ohio country. 1 inch to approx. 35 miles.  $11\frac{1}{2} \times 27$ . Shows streams, settlements, forts, and the tract of land known as "Vandalia." Annotation: "A True Copy compared with the Original Draught remaining in the Possession of Samuel Wharton Esqr. Philadelphia October 27th 1781. Thos. Hutchins."

RG 360: PCC, item 48.

1783

72. An Accurate Map of the United States of America, with Part of the Surrounding Provinces agreeable to the treaty of Peace of 1783. Compiled and published by John Cary, London. 1 inch to approx. 65 miles. 24½ x 27½. Shows generalized topography, towns, forts, and Indian villages and tribes. Includes text of articles I-III of the treaty. RG 76: Ser. 8, No. 22.

73. A new map of the United States of North America with the British Dominions on that Continent &c. By Samuel Dunn, Mathematician; Improved from the Surveys of Capt. Carver.

> Published 1783 by Sayer & Bennett, London. 1 inch to approx. 225 miles.  $21\frac{1}{2} \times 14$ . Shows towns, forts, and Indian tribes. Table lists the States and the remaining British colonies in North America.

RG 76: Ser. 8, No. 24.

74. A new map of North America with the West India Islands. Divided according the Preliminary Articles of Peace, Signed at Versailles, 20 Jan. 1783. Wherein are particularly Distinguished the United States and the Several Provinces, Government, &ca. which Compose the British Dominions, Laid down according to the Latest Surveys, and Corrected from the Original Materials, of Govern. Pownall, Membr. of Parliamt. 1783.

> 1 inch to approx. 80 miles.  $21\frac{1}{2} \times 47$  (on 2 sheets). Shows towns, forts, roads, and Indian tribes and villages. Inset: map of Baffin Bay-Hudson's Bay area.

RG 76: Ser. 8, No. 29.

75. The United States of America with the British Possessions of Canada, Nova Scotia, & of Newfoundland, Divided with the French; and the Spanish Territories of Louisiana and Florida according to Preliminary Articles of Peace Signed at Versailles the 20th of Jany. 1783.

> Published by Sayer & Blennett, London. 1 inch to approx. 100 miles. 21 x 28<sup>1</sup>/<sub>2</sub>. Shows generalized topography, towns, forts, and Indian tribes and villages. Includes text of article III of the treaty.

RG 76: Ser. 8, No. 19.

76. A New and Correct Map of North America in which the Places of the Principal Engagements during the present War, are accurately Inserted. And the Boundaries as Settled by Treaty in 1783.

Engraved by John Lodge and published by John Bew, London. 1 inch to approx. 200 miles. 11½ x 15. RG 76: Ser. 8, No. 20.

77. The United States of North America with the British & Spanish Territories according to the Treaty, Engraved by Wm. Faden, 1783.

> 1 inch to approx. 100 miles. 22 x 30. Shows generalized topography, towns, and Indian tribes and villages.

RG 76: Ser. 8, No. 23.

 The United States of America laid down From the best Authorities, Agreeable to the Peace of 1783.

> Published by John Wallis, London. 1 inch to approx. 100 miles. 20 x 25. Shows generalized topography, towns, Indian tribes, and the Nova Scotia fishing banks. Annotation: "Rec'd from Department of State Washington May 25, 1848."

RG 76: Ser. 8, No. 21.

79. The United States of America, according to the Treaty of Peace of 1784 [1783].

Compiled and engraved by Russell [first name unknown]. Undated. 1 inch to approx. 200 miles. 8½ x 10. Ref. Coll.

- 1784
- 80. Carte Des Etats-Unis D'Amerique, et du Cours du Mississippi; redigee d'apres differentes Cartes et Relations Anglaises, et les operations de la derniere Guerre avec Les Nouvelles Limites Generales fixees par les articles preliminaires de paix ... par le Sr. Brion de la Tour.

Published in 1784 by Esnauts & Rapilly, Paris. 1 inch to approx. 70 miles.  $21\frac{1}{2} \times 28$ . Shows generalized topography, towns, forts, and Indian tribes. Includes table listing population of the individual States. Annotations: Sketched outlines of the new States proposed by Thomas Jefferson for establishment in the Mississippi Valley and the note "Rec'd from Librarian of Congress-7 Jany 1829."

RG 76: Ser. 8, No. 28.

# Part III. Maps of Areas Within Individual Colonies or States

The maps of individual Colonies or States or areas within them are arranged alphabetically by State and thereunder chronologically. The title is followed by facts of publication, scale and dimensions, and a brief description, including any insets or

# CONNECTICUT

### Undated

81. Drafts of the harbour & fortresses of New-London in Connecticut.

> Manuscript map compiled by Richard Gridley. 1 inch to 990 feet. 22 x 28. Shows the towns of Groton and New London, and soundings in the harbor. The map is inscribed by Gridley to General Washington.

RG 360: PCC, item 60.

- Ca. 1780
- 82. Draft of the port and town of New London with the forts erected and proposed to be erected for its defense.

Manuscript map compiled by Samuel Mott. 1 inch to 990 feet.  $30 \times 20$  ½. Shows soundings in the harbor and structures along the shore. Includes an explanatory key.

RG 360: PCC, item 60.

# 1781

83. A Plan or Representation of Simsbury Mines or Newgate Prison, in the State of Connecticut, with the Plan of a Stockade or Stone Work proposed to be Erected for Securing the Prison.

Manuscript map compiled by Samuel Mott. 1 inch to 20 feet. 14½ × 18. Includes explanatory remarks about the proposed plan of construction.

RG 360: PCC, item 149, vol. 1.

### DELAWARE

1654-55

 Nova Suecia: Eller the Swenska Revier in India Occidentatis.

Manuscript "Tracing of a map of the Delaware River, drawn by Peter Lind-

annotations. Appearing last is the file location that indicates whether it is in the Reference Collection of the Cartographic Archives Division or filed with a particular record group. Series numbers and individual file numbers are given where necessary.

> strom, Royal Swedish Engineer. 1654 and 1655," Scale indeterminate. 10 x 15½. Additional annotation indicates copy was made "To accompany the report of A. R. Hasson of October 24, 1884."

RG 77: E267/2.

### 1655-1736

85. [Wilmington.]

Manuscript panel comprising (1) an outline map of the site of Wilmington, Del., "From Lindstrom's Map, 1655," and (2) "Wilmington as laid out in 1736," showing the street plan and a few buildings. Scales not indicated.  $7 \times 13$ .

RG 77: E213.

## DISTRICT OF COLUMBIA

## 1771

86. [Hamburgh.]

A printed plat of (the town of) Hamburgh, as laid out in 1771, in that part of Maryland later ceded for the establishment of the District of Columbia. Scale not indicated.  $12 \times 17$ . Shows street names and block numbers.

RG 79: NCP-0-1.

# 87. [Hamburgh.]

A printed plat of Hamburgh, as laid out in 1771, superimposed on the street plan later established for the District of Columbia. Shows block numbers for both grids. Scale not indicated.  $17\frac{1}{2} \times 23\frac{1}{2}$ .

RG 79: NCP-0-4.



## FLORIDA

## Undated

 Delineatio munimenti et Portus S. Augustini. Photocopy, apparently made from a glass negative, of a map of St. Augustine. Compiler and publisher unidentified. Scale not discernible. 6 x 7. RG 77: Dr. 72, sheet 28/7.

## 1588

 S Augustini pars est terrae Florida sub latitudinae 30 gradora vero maritima humilior est, lancinata et insulosa.

Photocopy apparently made from a glass negative. Author and publisher unidentified. Scale not indicated.  $17 \times 22$ .

RG 77: Dr. 72, sheet 28/2.

## 1605

90. La Citte Sainct Augustin toute Bastie de Maisons...

Photocopy apparently made from a glass negative. Author and publisher unidentified. Scale not indicated.  $9 \times 12$ . Map is a reduced variant of that described in entry 73. Includes a blueprint copy.

RG 77: Dr. 72, sheet 28/6.

1762

91. Plan of the Town and Harbour of St. Augustin. Photocopy apparently made from a glass negative. Compiler and publisher unidentified. 1 inch to ¾ mile. 10½ x 13. Includes a blueprint copy.

RG 77: Dr. 72, sheet 28/4.

## 1763

- 92. liano della Citta e Porto di Sant'Agostino.
  - Photocopy apparently made from a glass negative. Original was drawn by Giuseppe Pazzi. 1 inch to ¾ mile. 9½ x 12. Map is an Italian version of that described in entry 76. Includes a blueprint copy.

RG 77: Dr. 72, sheet 28/5.

# 1764

93. Plan du Port de St. Augustin dans la Floride. Photocopy apparently made from a glass negative. Author and publisher unidentified. 1 inch to approx. 2 miles. 9½ x 7½. Includes a blueprint copy. RG 77: Dr. 72, sheet 28/10.

1775

94. Hutchins' Plan of the Escambia River.

Manuscript copy of the original compiled in 1775. 1 inch to approx. 1 mile. 28 x 18. Includes descriptive remarks about physical and cultural features along the river. Annotation: "E33 Escambia River from Hutchins Wilson J. Purcell."

RG 77: L6/1.

95. A Plan of Amelia Harbour and Barr in East Florida Survey'd in Jany. 1775. By Jacob Blainey, Master of his Majesty's Schooner St. John.

> 1 inch to approx. ½ mile. 25 x 18½. Shows soundings in the harbor andincludes descriptive notes on the bar, tides, and winds. A key identifies various features around the harbor. Annotations: "Copied by H. G. Wright, Lt. of Engs., March 1842" and "Copy Sent-informallyto Hon. D. L. Yules Augt. 22, 1879." RG 77: Dr. 71/1.

1777

96. A Plan of St. Augustine Town and its Environs in East Florida from an Actual Survey made in 1777 by J [oseph]. Purcell Surveyor.

> Manuscript. 1 inch to approx. 600 feet. 18 x 27. Includes a key to principal streets and buildings.

RG 77: L53/1.

97. Plan of the Town of St. Augustine the Capital of East Florida.

Photocopy apparently made from glass negative; original engraved by Thomas Jefferys and published by William Faden, London. 1 inch to approx. 300 feet.  $10\% \times 13\%$ . Shows detailed street plan of the town. Includes a blueprint copy.

RG 77: Dr. 72, sheet 28/3.

## 1778

98. A Map of the Road from Persac oli in W. Florida to St. Augustine in East Florida From a Survey made by Order of the late Hon. Col. John Stuart Esq. His Majesty's Superintend't of Indian Affairs Southern District in 1778 by Joseph Purcell.

Blueline facsimile of the original. 1 inch to approx. 4 miles.  $32 \times 100$  (on 2 sheets). Shows the main road, lesser routes, streams, and Indian villages in northern Florida. Includes a table showing mileages between various points by different routes.

Ref. Coll.

1780

- 99. A Plan of Cowpen Creek on the East side of Perdido Bay and From its landing Place to Pensacola From a survey performed by Order of Major General Campbell in June 1780 By Joseph Purcell.
  - Manuscript. 1 inch to approx. 1,500 feet. 21 x 30. Explanatory notes indicate the route of Purcell's survey and a route he suggests as suitable for "a good Carriage Road."

RG 77: L1.

100. Plan Of the Town of Pensacola in West Florida of Fort George and Works adjacent, newly erected for the necessary Defences & Security of said Place by order of Major General John Campbell under the Direction of Henry Heldring Capt. Lieut. 3rd Regt. Waldecks.

> A manuscript map compiled by Heldring in 1780. 1 inch to 400 feet. 25 x 16½. Shows the town of Pensacola, Fort George, and auxiliary fortifications. Includes a key to various structures and a perspective view of Fort George.

- RG 77: Letters received, F206, 1836.
- 101. Plan and Section of a redout for 50 men and 4 canon up on the highest ground N by W. byond Fort George, laid out by order of Major General Campbell the 26th Febr. 1780.

A manuscript map compiled by Henry Heldring, "assistant Engineer." 1 inch to 20 feet.  $27 \times 19$ . Includes a section of the redoubt and a key to its various parts.

RG 77: Letters received, F206, 1836.

1781

 A Plan of Pensacola Harbour from 1st Entrance to the Town 1781.

Manuscript, probably a copy of the original. Compiler unidentified. Scale not indicated.  $21 \times 30$ . Shows roads, forts, settlements, and offshore soundings. Inset: plan of Fort Charlotte, southwest of Pensacola.

RG 77: L5.

1783

- 103. A Plan of St. Augustine in East Florida From a Survey in 1783 by Joseph Purcell.
  - Manuscript tracing "Made in Office of the Chief of Engineers August 1916 from original loaned by Mr. W. W. Dewhurst, St. Augustine, Fla." Scale not indicated. 19 x 28½. Includes a key to principal streets and buildings.

RG 77: L53/2.

- 104. [Same as preceding entry.] Blueprint of the map described in entry 103. 19½ x 28.
   RG 77: Dr. 72, sheet 49/13.
- 105. Plan of the Town and Harbour of St. Augustine, in East Florida.

Photocopy apparently made from glass negative; original engraved by John Lodge and published by John Bew, London. 1 inch to approx. 1 mile.  $8\frac{1}{2} \times 11$ . Map is a variant of that described in entry 76.

RG 77: Dr. 72, sheet 28/9.

1785

106. Plano del Castillo de San Marcos en San Agustin de la Florida Oriental.

Manuscript copy drawn in 1884 of the 1785 original from the files of the military engineer headquarters in Madrid. 1 inch to approx. 30 feet.  $39 \times 25$  Å. A key identifies various parts of the fort. Includes side views of three sections of the fort. Annotation: "Copy sent to Capt. W. T. Russell with letter of Jan. 21, 1885."

RG 77: Dr. 72, sheet 26.

107. Plano del Castillo de Sn Marcos cituado a 29 [degrees] y 40 minutos de latitd. en la Florida del Este.

> Probably a second manuscript copy of the map cited in entry 106, differing chiefly in title.

RG 77: Dr. 72, sheet 27.

## GEORGIA

## Undated

108. A Map of Savannah River beginning at Stone-Bluff, or Nexttobethell, which continueth to the Sea; also, the Four Sounds Savanah, Hossabaw, and St. Katharines with their Islands likewise Newport, or Serpent River, from its mouth to Benjehova bluff Surveyed by William Noble of Brahm late Captain Ingenier under his Imperial Majesty Charles the VII.

Manuscript tracing of the original. 1 inch to approx. 2 miles. 28 x 57. Shows towns and roads; coloring distinguishes varying terrain and vegetation types. RG 77: Z424.

1756

109. An Actual Survey of the Lands of Messrs Elliots Esquires. Situated upon Great Ogechee River a little below the Ferry. Consisting in the whole, of [3,105] Acres of Land.

> A manuscript map compiled by Claud Thomson in 1756. 1 inch to 660 feet.  $35\frac{1}{2} \times 23$ . Shows settlement of Mount Proscer and includes a table of acreages for specific tracts of forest, grazing, and croplands. Annotated with several boundary changes and a statement, signed by R. E. Elliot in December 1846, that "The Double Pencil Lines show the Lines between Mr. Heyward and myself as Established by agreement."

RG 77: N65(1).

1762

110. Copy of a Survey of Cockspur Island [Ga.] and the Plan of the Fort, at A, as originally made and designed by J. W. G. [Wm] De Brahm. Col. of Engrs. in June 1762.

> Manuscript copy of the original. 1 inch to  $\frac{1}{2}$  mile; fort plan drawn at 1 inch to 20 feet. 15 $\frac{1}{2}$  x 18. Annotation: "This copy was taken from lithographic documents in the possession of Dr. Stevens the

Historian of the State of Georgia, who politely granted the favor. At the time this survey was made, the South Channel was the principal channel and used exclusively by large vessels. Fort Pulaski 26th July 1842. J. K. F. Mansfield Capt Corps Engineers."

RG 77: Dr. 70, sheet 24.

### 1769

111. To The Honorable James Read Esqr: This Plan Of his Plantation call'd Lancaster, in the Province of Georgia and Parish of Christ Church Is Address'd By his most Obedient Servant Saml Savery.

> Manuscript map dated October 23, 1769. 1 inch to 1,260 feet.  $19\frac{1}{2} \times 30$ . Shows the Read plantation and the boundaries and owners of nearby tracts along the Ogeechee River. Includes a key to various locations.

RG 77: N65/4.

#### 1779

112. Plan of the Siege of Savannah, with the joint Attack of the French and Americans on the 9th October 1779 In which they were defeated by his Majesty's Forces under the Command of Major Genl. Augustin Prevost, From a Survey by an officer.

Published in 1784 by William Faden, London. 1 inch to approx. 400 feet.  $16\frac{1}{2} \times 23$ . Shows positions of the opposing forces. Annotations: the name "Wilson" and "Rec'd from Maj. Genl. [Alexander] Macomb, Dec. 5th 1839."

RG 77: Dr. 68, sheet 1.

## 178**0**

113. Sketch of the Northern Frontiers of Georgia, extending from the Mouth of the River Savannah to the Town of Augusta, By Archibald Campbell Lieut. Col. 71st Regt.

> Engraved and published in 1780 by William Faden, London. 1 inch to approx. 100 miles.  $33\frac{1}{2} \times 25$ . Shows cultivated areas, roads, and settlements along the lower Savannah River below Ebenezer. Insets show the river above Ebenezer to Augusta.

Ref. Coll.

See also entries 1(3), 2(34), 4(23), and 70

#### LOUISIANA

#### Undated

114. Photocopy of a panel of 3 Dutch maps by an unknown compiler, entitled (a) "Grondvlakte van Nieuw Orleans de Hoofdstad van Louisiana," a town plan of New Orleans; (b) "De Uitloop van de River Mississippi;" and (c) "De Oostelyke ingang van de Mississippi met een Plan van het Fort, 't welk het Kanaal beheerscht," another map of the mouths of the Mississippi.

> Individual map scales vary. 11 x 14. Annotation: "Map No. 9 Offered by State of Louisiana April 6, 1904. Frank H. Mortimer, Commissioner."

RG 267: Louisiana v. Mississippi, La. No. 9.

- 115. De Uitloop van de Rivier Mississippi.
  - Enlarged photocopy of the map cited above as "b" in entry 114. 1 inch to approx. 10 miles.  $11 \times 14$ . Shows streams and settlements around New Orleans and the mouths of the Mississippi River. Annotation: "Map No. 9A, Offered by State of Louisiana April 6, 1904. Frank H. Mortimer, Commissioner."
  - RG 267: Louisiana v. Mississippi, La. No. 9A.
- 116. A New Map of the River Mississippi from the Sea to Bayagoulas.

Photocopy of a map by an unknown compiler. 1 inch to approx. 8 miles. 11 x 14. Shows streams and settlements around New Orleans and the mouths of the Mississippi River. Annotation: "Map No. 12 Offered by State of Louisiana April 6, 1904. Frank H. Mortimer, Commissioner."

RG 267: Louisiana v. Mississippi, La. No. 12.

#### 1744

117. Plan de la Nouvelle Orleans sur le Manuscrits du Depot des Cartes de la Marine. Par. N. B. Ingr. de la M. 1744.

> Compiled by Nicolas Bellin; published in 1827 in the *Histoire Generale de la Nouvelle France* by P. de Charlevoix. 1 inch to approx. 120 feet. 12 x 14. A key identifies principal buildings in the city. RG 92: Map 107, sheet 12.

1778

118. Plan of the Mouths and Passes of Mississippi River, from the Mexican Gulf to the upper Confluence of S. W. Pass, drawn in Jany. 1778, and copied at New Orleans in March 1804.

> Manuscript. 1 inch to approx. 1 mile. 28 x 20½. RG 77: M3/1.

119. Plan du Lac Ponchartrin dans la Province de la Louisiane, Par la latitude de 30 detrés 36. m. nort. copié apres celui Levé par Jph. Briones Capne. et Pilote de la Goelette au Roy L'industries, par ordre de Don Bernard de Galvez Gouverneur de cette Province L'anée 1778.

Manuscript. 1 inch to approx. 2½ miles. 17½ x 21½. Shows soundings in the lake.

RG 77: M2.

#### 1779

120. Plats of private land grants in West Florida [Louisiana].

Three manuscript plats, accompanied by a surveying warrant from Peter Chester, Governor of West Florida, to Elias Durnford, Surveyor General, regarding tracts on the east bank of the Mississippi River north of Baton Rouge. Included are: (1) Two variant plats of the Montfort Browne grant, each at the scale 1 inch to  $\frac{1}{2}$  mile. Dimensions are 25 x 20 and 15 x 21 $\frac{1}{2}$ , respectively. Plat No. 2 bears field notes on verso; (2) Plat of the Alexander Duncan grant, including a verbal description of the boundary lines. 1 inch to  $\frac{1}{2}$  mile. 21 x 28 $\frac{1}{2}$ . Dimensions of the surveying warrant are 10 x 15.

RG 49: PLC Fla.

## MAINE

## 1705

 Casco Bay Fort in the Province of Main in America Latitude 44-00.

> Sepia print of the original compiled by J. Redknap. 1 inch to approx. 15 feet. 23 x 18. A key identifies individual structures within the fort. Annotation: "Traced March 2, 1904, from copy on file

in Collection of Hon. James P. Baxter by C. C. Manning."

RG 77: Dr. 10, sheet 111/1.

122. Fort at New Casco, Built by Col. Redknap in 1705.

Sepia print of the original. An oblique view of the fort drawn at an undetermined scale. 8 x 8. Annotation: "Note-The ground plan of this fort was found in the office of the Public Records, London by James P. Baxter, in 1886." RG 77: Dr. 10, sheet 111/2.

## 1775

123. Falmouth Neck, as it was when Destroyed by Mowatt, October 18th 1775. Sepia print of the original. 1 inch to approx. 250 feet. 17 x 25. Shows the area destroyed by the British bombardment.

RG 77: Dr. 10, sheet 111/3.

#### 1776

124. Chart of Penobscot Bay and part of Penobscot River State of Maine.

Published in 1776 by J. F. W. Des Barres, London. 1 inch to approx. 2 miles.  $45 \times 32$ . Shows topography, streams, and settlements along the coast and on the offshore islands.

RG 77: Al

See also entry 1(6).

#### *MASSACHUSETTS*

## 1775

125. Boston its Environs and Harbour, with the Rebels Works Raised Against That Town in 1775, from the Observations of Lieut. Page of His Majesty's Corps of Engineers, and from the Plans of capt. [John] Montresor.

> Engraved and published in 1778 by William Faden, London. 1 inch to approx. 2,000 feet.  $18 \times 34$ . Shows topography, towns, roads, and fortifications around Boston Bay. Annotation: "Rec'd from Gen Macomb Dec. 5th 1839" and "Engineer Department Washington."

RG 77: Dr. 19, sheet 5.

1776

126. A Chart of the Harbour of Boston, With Soundings, Sailing-Marks, & c. Taken From Holland's Surveys Carefully Revised and Corrected, by Osgood Carleton Esqr. Teacher of Mathematics Boston.

> Published by J. F. W. Des Barres, London, and W[illiam]. Norman, Boston. 1 inch to approx. 2,000 feet.  $29\frac{1}{2} \times 41\frac{1}{2}$ . Shows the city of Boston, soundings in the harbor, and topography of the lands around the harbor.

RG 77: B1/1.

127. No. 9. Des Barres Map of Boston Harboure Ms. Published 1776 by J. F. W. Des Barres, London. 1 inch to approx. 400 feet. 32 x 42½. Shows the roads and settlements around Boston Bay.

RG 77: B1/2.

See also entries 1(5), 2(12, 26, 40, 42), and 4(1, 2, 2a).

# NEW HAMPSHIRE

1784

- 128. A Topographical Map of the Province of New Hampshire, Surveyed agreeably to the Orders and Instructions of the Right Honourable the Lords Commissioners for Trade and Plantations; unto Samuel Holland Esqr. His Majesty's Surveyor General of Lands for the Northern District of North America By...Mr. Thomas Wright, Mr. George Sproule, Mr. James Grant, Mr. Thomas Wheeler & Mr. Charles Blaskowitz.
  - Published in 1784 by William Faden, London. 1 inch to 4 miles. 25 x 35 (on 2 sheets). Shows roads, townships, and settlements.

RG 77: U.S. 9.

#### NEW JERSEY

1761

- 129. [Sandy Hook (?) Lighthouse reservation.]
  - Untitled blueprint copy of a survey of a tract of land "Surveyed Octo 12th, 1761. By Fran Maerschalk City Surveyor." Scale not indicated.  $7 \times 13$ . Includes the site of a lighthouse, possibly on Sandy Hook.

RG 77: Dr. 44, sheet 124/1.

130. William Lawrence Map of the Highlands.

Blueprint of the 1765 original. Scale not indicated. 18 x 27. Shows chain traverses and distances from a survey of the Atlantic Highlands on the New Jersey side of Lower New York Bay. Annotation: "Enclosure 'B' to letter of Dec. 1, 1890." RG 77: Dr. 44, sheet 124/3.

1776

- 131. Sketch of Trenton as it was Decr. 26th 1776. Photocopy of the original published by H. S. Tanner apparently as an illustrative plate in a book. 1 inch to approx. 3,000 feet. 8 x 13. Shows roads and troop positions and movements.
  - Ref. Coll.
- 132. Plan of 96 Acres of Sand, part of a Tract called Billingsport in the Township of Greenwich in the State of New Jersey, Conveyed by Margaret Paul and Benjamin Weatherby, to George Clymer & Michael Hillegas in Trust for the United Colonies,—on the 5th July 1776.

Manuscript. 13 x 8. Scale not indicated.

RG 77: Dr. 118, sheet 51a.

#### 1777

- 133. Poste de Belling's Port [Billingsport, N.J.].
  - Manuscript plan, by an unknown compiler, shows the fort and what appears to be planned additions. Scale not indicated.  $6\frac{1}{2} \times 8$ .

RG 360: PCC, item 60.

134. Part of New Jersey, embracing Trenton & Princeton; to exhibit the operations of the American & British Armies, Jany. 1st, 2nd, & 3rd, 1777 with Genl. Washington's previous movements against the Hessians, under Col Rahl, at Trenton, Decr. 25th & 26th. 1776.

> Photoreproduction of the original from James Wilkinson, Diagrams and plans illustrative of the principal battles and military affairs treated of in "Memories of my own times" (Philadelphia: 1816). 1 inch to 1 mile.  $15 \times 15$ . Shows positions and movements of the opposing forces.

Ref. Coll.

135. Military Movements in New Jersey.

Photocopy of map from an unidentified book. Scale not indicated.  $18 \times 12$ . Shows towns, roads, and troop positions and movements.

- Ref. Coll.
- 136. Battles of Trenton and Princeton.
  - Photocopy of map from an unidentified book. 1 inch to approx.  $1\frac{1}{2}$  miles.  $16\frac{1}{2} \times 10\frac{1}{2}$ . Shows topography, roads, and troop positions and movements at the two battlefields. A key locates specific units.

Ref. Coll.

137. Affair of Princeton, January 3rd 1777.

Photocopy of the original from Wilkinson, cited in entry 134. 1 inch to approx. 2 miles.  $12\frac{14}{2} \times 9\frac{16}{2}$ . Shows topography, roads, and positions of the opposing forces.

Ref. Coll.

1778

138. The Province of New Jersey Divided into East and West, commonly called the Jerseys.

Engraved and published in 1778 by William Faden, London. 1 inch to approx. 7 miles. 32½ × 26. Shows topography, counties, towns, and roads. Ref. Coll.

139. A Chart of Sandy Hook Bar, the Entrance of Hudson's River; Shewing the Position of the British Fleet, under the Command of Admiral Lord [Richard] How[e]. and the Works Erected at Sandy Hook, for the Defence of the Light House; under the Command of General Charles O'Hara. July 13th, 1778.

> Manuscript. 1 inch to approx. 1,800 feet. 39 x 33½. Shows offshore soundings and locations of ships and shore batteries. RG 77: R8

140. [Same as preceding entry.]

Blueline facsimile of the map described in entry 139 annotated "Copy of Original Mss. Chart in Archives of U.S. Engineers. Washington, D.C. Reduced Photographic Facsimile made in Office of U.S. Coast & Geodetic Survey, Jan. 1885." 1 inch to approx. 4,000 feet. 16½ x 14½. Ref. Coll.

1784

141. A Chart of the Bar of Sandy Hook the Entrance of Hudsons River in the Province of New Jersey; Survey'd in 1782, By Lieut. Hills, of the 23d Regt. and private Draftsman To His Excellency the Commander in Chief.

> Published in 1784 by William Faden, London. Scale not indicated. 28 x 24. Shows offshore soundings and location of Sandy Hook lighthouse.

RG 77: R7.

See also entries 1(8), 2(14, 28, 36-40, 44), and 4(7, 8, 22, 31, 32, 36).

# NEW YORK

**Undated** 

142. Plan of Fort George.

Undated manuscript plan by an unknown compiler. Scale not indicated.  $13 \times 8$ .

RG 360: PCC, item 60.

#### 143. [New York City and Vicinity.]

Untitled manuscript outline map of New York City and vicinity, apparently at the time of the Revolution. 1 inch to approx. 4 miles.  $10 \times 10$ ½. Shows place names and some soundings in New York Harbor and Raritan Bay.

RG 77: D642/2.

144. Sketch of Stony Point.

Manuscript map by an unknown compiler. Scale not indicated. 16½ x 13½. 'Shows fortified lines around Stony Point. RG 360: PCC, item 60.

## 1600-1800

145. Forts, Batteles, Batteries on the Niagara Frontier. Copyright 1919 by Peter A. Porter; apparently an illustrative plate from a book. 1 inch to 2 miles. 18 x 9½. Shows sites of forts and battles along the Niagara River, chiefly from the French and Indian wars and the Revolution.

Ref. Coll.

Ca. 1733

- 146. New York and Perth Amboy Harbours.
  - Manuscript, "From Popple's Map of the British Empire in North America 1733." 1 inch to approx. 3½ miles. 11 x 10. Outline map shows settlements around New York Harbor and some soundings in the harbor. Tracing apparently was made in the 1880's.

RG 77: D642/1.

## Ca. 1755

147. Untitled map of Lake George-Lake Champlain area.

Unidentified; apparently an illustrative plate from a book. Scale not indicated. 9 x 6. Shows the location of Crown Point and Forts William Henry, Ticonderoga, and Edward [N.Y.].

Ref. Coll.

#### 1757

- 148. Plan of The Attack on Fort William Henry. 1757.
  - Engraved by George G. Smith for George Bancroft's *History of the United* States (Boston: 1852). 1 inch to approx. 1,000 feet.  $5 \times 7$ . A key shows the location of attacking troops and guns. Includes two copies. Inset: plan of the fort.

Ref. Coll.

## 1758

- 149. Map of the Outlet of Lake Horicon to illustrate [Gen. James] Abercrombie's Attack on Ticonderoga. July 1758.
  - Engraved by George G. Smith for Bancroft's *History of the United States*, cited in entry 148. Scale not indicated. 5 x 7½. Includes a key to troop positions and movement.

Ref. Coll.

150. A Plan of the Town and Fort of Carillon at Ticonderoga; with the Attack made by the British Army Commanded by Genl. Abercrombie, 8 July 1758.

> Engraved by Thomas Jefferys; published in 1768 by Sayer & Jefferys, London. 1 inch to 180 feet. 14 x 17.

Shows topography, roads, fortifications, and troop positions. Ref. Coll.

1762

151. A Survey of Lake Champlain, including Lake George, Crown Point and St. John. Surveyed by Order of His Excellency Major-General Sr. Jeffery Amherst, Knight of the most Honble. Order of the Bath, Commander in Chief of His Majesty's Forces in North America; (now Lord Amherst) By William Brassier, Draughtsman, 1762.

> Published in 1776 by Sayer & Bennett, London. 1 inch to approx. 6 miles. 27 x 21½. Shows topography, settlements, and the battlefields of October 1776. Inset: map of Lake George compiled in 1756 by Captain Jackson. RG 76: Ser. 8, No. 51.

152. [Same as preceding entry.]

Copy of the map cited in entry 151. 26  $\times$  20. Annotation: penciled grid superimposed over lake areas.

RG 77: Ama 66.

#### 1766

- 153. A Plan of the City of New York & its Environ. to Greenwich on the North or Hudson's River and to Crown Point on the East or Sound River. Manuscript tracing, apparently made in the 1880's, of a part of the map described in the title. 1 inch to 1 mile. 17 × 9½. Shows rocks and soundings in New York Harbor and Raritan Bay.
  - RG 77: D642/4.

## **1766-6**7

154. To his Excellency Sir Henry Moore, Bart..Captain General and Governour in Chief, In and Over his Majesty's Province of New York and the Territories depending thereon in America Chancellor and Vice Admiral of the Same. This Plan of the City of New York and its Environs, Survey'd and Laid down: Is Most Humbly Dedicated by His Excellency's Most Obedt Humble Servant, B[ernard]. Ratzer Lieut. in His Majesty's 60th or Royal American Regt. [Surveyed 1766-67]. Engraved by Thomas Kitchin; pub-

lished in 1776 by Jefferys & Faden,

London. 1 inch to approx. 900 ft. 48 x 35½ (on 2 sheets). Shows roads, private estates, cultivated areas, numerous buildings, and a panoramic view of Manhattan Island from Governor's Island. RG 77: D70.

## 1771

155. Map of the Province of New York, 1771, Showing the Country of the Six Nations. Facsimile, published for the Eleventh Census of 1890, of a map originally titled "To His Excellency William Tryon Esqr. Captain General & Governor in Chief of the Province of New-York &c. &c. This Map of the Country of the VI Nations Proper, With Part of the Adjacent Colonies Is humbly inscribed by his Excellency's Most Obedient humble Servant Guy Johnson 1771."

> 1 inch to approx. 40 miles.  $9\frac{1}{2} \times 12$ . Shows locations of trails, forts, towns, and Indian tribes.

RG 29: General Records.

## 1772

156. Plan of Bedlow's Island Surveyed at the Request, and in the Presence, of a Committee of the Corporation of the City of New York. Containing above Highwater Mark 9 Acres and 3 Roods. Surveyed the 27th June 1772. By Gerard Banckes City Surveyor.

Manuscript. 1 inch to 66 feet. 14½ x 19½. Annotation: "Engr. Dept. August 7, 1843. Received with Col [J. J.] Abert's letter of August 5. (A. 336)."

RG 77: Dr. 38, sheet 1.

#### 1775

- 157. Battle Near Lake George, September 8, 1775. Unidentified; apparently an illustrative plate from a book. Scale not indicated. 5½ x 9. A panel of two panoramic views of the battlefield, including a key to positions and movements of the troops. Ref. Coll.
- 158. [A group of three maps accompanying a report by Bernard Romans to the Committee of Safety at New York, regarding the fortifications near West Point.]
  - a. Manuscript map shows existing and proposed fortifications at Martelaer's

Rock, across the Hudson River from West Point. 1 inch to approx. 350 feet. 12<sup>1</sup>/<sub>2</sub> x 8. Numbered sites are keyed to the Romans report.

- b. Manuscript map shows fortifications and their fields of fire at Martelaer's Rock. 1 inch to 1,320 feet. 12½ × 8.
- c. Manuscript plan of a fort at Martelaer's Rock. 1 inch to approx. 40 feet. 8 x 12½.
- RG 360: PCC, item 67, vol. 1.
- Ca. 1776
- 159. Survey of the Country adjacent to Kingsbridge exhibiting the positions occupied by Genl. Washington during the War of the Revolution.
  - Manuscript compiled apparently in 1819. 1 inch to 440 feet. 67½ x 59 (on 4 sheets). Shows topography, roads, and Revolutionary War fortifications around Kingsbridge, on the Hudson River. RG 77: D56.
- 160. Fort Independance [sic].
  A manuscript plan of Fort Independence, near Kingsbridge, by an unidentified compiler. Scale not indicated. 6½ x 7½. The plan, which had belonged to Henry Heldring, a military engineer with the British service during the Revolution, was presented to the U.S. Government by the Duke of Saxe Weimar in 1836.
  - RG 77: Letters received, F206, 1836.
- 161. [Hudson River in the vicinity of West Point.] Manuscript map by an unknown compiler. 1 inch to 1,320 feet. 11½ x 20½. A general map of the river from Martelaer's Rock, near West Point, southward to Sayberry Island. RG 360: PCC, item 67, vol. 1.
- 162. Sketch of a Map Shewing the Present Situation of the Fortifications Already Erected and to be Erected [at Martelaer's Rock near West Point]. Manuscript map by an unknown compiler. Scale not indicated. 16 x 12. Includes a key to structures shown. RG 360: PCC, item 67, vol. 1.
- 163. A Map of the Province of New-York, Reduc'd from the large Drawing of that Province,

Compiled from Actual Surveys by Order of his Excellency William Tryon, Esqr. Captain General & Governor of the Same, By Claude Joseph Sauthier; to which is added New-Jersey, from the Topographical Observations of C. J. Sauthier & B. Ratzer.

Engraved and published in 1776 by William Faden, London. 1 inch to approx. 15 miles.  $31 \times 24$ . Shows roads, counties, and towns.

RG 77: U.S. 3.

164. Position of the American Army at New York and the Battle of Long Island, August 27th, 1776.

> Photocopy of a map from an unidentified book. 1 inch to approx. 1 mile. 18½ x 11½. Shows roads, forts, and troop positions and movements on Manhattan Island and adjacent parts of Long Island. Ref. Coll.

165. Untitled map showing the Battle of White Plains.

Printed; apparently an illustrative plate from a book. Scale not indicated. 8½ x 11. Shows topography, roads, and positions of the opposing forces. Ref. Coll.

166. Operations after the evacuation of New York. 1776.

> Photocopy of a map from an unidentified book. Scale not indicated. 16 x 10<sup>1</sup>/<sub>2</sub>. Shows topography, roads, forts, and troop positions in the area from upper Manhattan Island north to White Plains. Ref. Coll.

167. A Plan of the Country from Frogs Point to Croton River shewing the Positions of the American and British Armies from the 12th of October 1776 until the Engagement on the White Plains on the 28th.

> Variant of a map cited jin entry 166 drawn by S. Lewis and "Engrav'd for Washington's Life" by B[enjamin]. Jones. Published 1807 [?] by C. P. Wayne, Philadelphia. 1 inch to 1 mile. 17 x 10<sup>1</sup>/<sub>2</sub>. Ref. Coll.

168. Plan of the Country from Frogs Point to Croton River Shewing the Positions of the American & British Armies from the 12th of Oct. 1776 until the Engagement on the White Plains on the 28th.

> Engraved by J. Yeager, apparently for use as an illustrative plate in a book. 1 inch to approx. 2 miles.  $10\frac{1}{2} \times 8\frac{1}{2}$ . Shows topography, roads, and troop positions and movements along the lower Hudson Valley above Manhattan.

Ref. Coll.

169. Fort Washington and the North Part of New York Island.

Photocopy of a map from an unidentified book. 1 inch to approx. 4,000 feet.  $8 \times 11\%$ . Shows roads, fortifications, and troop positions.

Ref. Coll.

170. A Topographical Map of the Northn. Part of New York Island, Exhibiting the Plan of Fort Washington, now Fort Knyphausen, shewing the several Attacks of the Royal Army.

Engraved for Charles Stedman's History of the American War, published in 1793. 1 inch to approx. 1,800 feet.  $18\frac{1}{2} \times 11$ .

Ref. Coll.

171. A topographic Map of the North Part of New-York Island exhibiting the Plan of Fort Washington now Fort Knyphausen, With the Rebels Lines to the Southward which where forced by the troops under the Command of The Rt. Honble. Earl Percy on the 16th Novr. 1776, and Survy'd immediately after by order of his Lordship by Claude Joseph Sauthier. To which is added the Attack made to the North by the Hessians Surveyed by Order of Lieut. Genl. Knyphausen.

> A variant at the same size and scale of the map cited in entry 170. Includes red overprint showing routes of troop movements. Engraved for D. T. Valentine's *Manual* for 1859.

Ref. Coll.

1777

172. Untitled map showing Forts Clinton and Montgomery and vicinity, along the Hudson River.

Printed by R. H. Pease, Albany, N.Y., apparently as an illustrative plate in

a book. Scale not indicated.  $9 \times 6$ . Shows the two forts, topography, troop positions and movements, and naval vessels in the river.

Ref. Coll.

173. A Sketch of the Siege of Fort Schuyler [N.Y.] (1777) Presented to Col. [Peter] Gansevoort by L. Flury.

Printed; apparently an illustrative plate from a book. Scale not indicated.  $10\% \times 15\%$ . Includes key to fortifications and troop positions.

Ref. Coll.

174. Plan of the Position Taken by Genl. Burgoyne on the 10th of Octr. 1777 in which the British Army was Invested by the Americans Under the Command of Genl. [Horatio] Gates and Surrendered to Him on the 16th of October the Same Year.

> Drawn by Isaac A. Chapman from an original sketch made by an American officer; engraved for the *Analectic Magazine* by G. Fairman. 1 inch to 660 feet.  $10 \times 16$ . Shows topography, roads, and troop positions and movements at the battlefield of Saratoga.

Ref. Coll.

1779

175. A Chorographical Map of the Province of New-York in North America, Divided into Counties, Manors, Patents and Townships; Exhibiting Likewise all the private Grants of Land made and located in that Province: Compiled from Actual Surveys deposited in the Patent Office at New-York, By Order of His Excellency Major General William Tryon, By Claude Joseph Sauthier Esgr.

> Engraved and published in 1779 by William Faden, London. 1 inch to approx. 5 miles. 74 x 57 (on 4 sheets). Shows topography, counties, townships, private estates, roads, and settlements. RG 77: U.S. 7.

**176.** [Same as preceding entry.]

A variant of the map cited in entry 175 lacking certain overprinted colors.

81 × 58 (on 6 sheets).

RG 76: Ser. 8, No. 56.

177. The Country West of Hudson's or North River Occupied by the American Army under Washington.

> From a manuscript map drawn by Lord Stirling [William Alexander]; engraved by Rae Smith for use as an illustrative plate in an unidentified book published by Virtue, Emmins, & Co., New York. 1 inch to approx. 3½ miles. 10 x 7. Shows topography, roads, and settlements along the west bank of the Hudson River between Haverstraw Bay and Newburgh. Ref. Coll.

> See also entries 1(9), 2(17, 18, 26, 27, 36-39, 42, 44, 48), and 4(6, 14, 17-21, 31a, 32a).

#### 1783

178. [Kingston, N.Y. and vicinity.]

Manuscript outline map of the Kingston area by an unknown compiler. Scale not indicated.  $12 \times 29$ . Apparently accompanied a proclamation by the Kingston Board of Trustees stating its intention to grant 1 square mile of land to Congress for congressional residences.

- RG 360: PCC, item 46.
- 179. A Map of Stephen Moore's Land at West Point. Manuscript plat by Simeon DeWitt.
  1 inch to 1,320 feet. 15 x 19½. Shows two private land tracts and the forts at West Point.
  - RG 360: PCC, item 60.

## NORTH CAROLINA

- 1733
- 180. Sketch of Cape Fear River Bar and Entrance As surveyed in 1733 by Edward Moseley.

Manuscript tracing by Campbell. 1 inch to 1½ miles. 25½ x 19½. Shows soundings. Annotation: "Engineer Dept. March 31, 1853. Received with Report of Commission on Cape Fear Entrance dated Mar. 30, 1853."

- RG 77: H64.
- 181. Map of the Province of North Carolina By Edward Moseley, late Surveyor General of the said Province, 1733.

Manuscript tracing of the original. 1 inch to approx. 5 miles.  $43 \times 55$  (on 2 sheets). Shows streams, roads, towns, and Indian villages. Includes explanation and

key to various features. Insets: maps of Brunswick or Cape Fear Harbor; Beaufort or Top Sail Inlet; and Ocacock [Ocracoke] Inlet. Also includes sailing directions for Ocracoke. Annotation: "Engineer Department, Topographical Office, September 5, 1822. Copy. [Isaac] Roberdeau, Major, T[opographical]. Engineers."

RG 77: H47.

- 1738
- 182. To His Grace Thomas Hollis Pelham Duke of Newcastle Principal Secretary of State one of His Majesties most Honorable Privy Council, &c. This Chart of His Majesties Province of North Carolina With a full & exact description of the Sea-Coast, Latitudes, Capes remarkable Inlets, Bars, Channels, Rivers, Creeks, Shoals, depths of Water, Ebbing & Flowing of the Tides, the generally Winds Setting of the currents, Countries, Precincts, Towns, Plantations, and leading Marks, with directions for all the Navigable Inlets...

Published. Compiled by James Wimble. 1 inch to approx. 9 miles. 24 x 38½. Shows offshore soundings and settlements along the coast. Includes sailing directions. Annotation: "Engineer Dept March 31, 1853. Rec'd with Report of Commission on Cape Fear Entrance dated March 30/53 [illegible]."

#### RG 77: H62.

See also entries 1(10), 2(34), 4(24, 26), 204, 206, and 207.

183. [Same as preceding entry.]

Manuscript tracing of the map cited in entry 182, annotated to show different positions for the Outer Banks, apparently determined by later and more accurate surveys. Same approximate size and scale as the original. Annotation indicates it was traced "To accompany Report of S. T. Abert, U.S. Civil Engineer, Feb. 21, 1876."

RG 77: Canals 145/17.

# OHIO

## 1785

- 184. [Fort Harmar and vicinity.]
  - Manuscript map by an unknown compiler. 1 inch to 300 feet. 8 x 13. An

outline map showing the site of the fort at the junction of the Muskingum and Ohio Rivers.

RG 360: PCC, item 150, vol. 1.

185. Plan of Fort Harmar protracted by a scale of 40 feet to 1 Inch.

Manuscript plan by an unknown compiler. 1 inch to 40 feet. 13 x 11½. RG 360: PCC, item 150, vol. 1.

#### 1785-87

- 186. Township plats of the "Old Seven Ranges."
  - Manuscript plats (79 items) of the first public lands surveyed under the Land Ordinance of 1785, compiled by a survey team under the direction of Thomas Hutchins, Geographer (later Surveyor General) of the United States. 1 inch to ½ mile. Approximately 20 x 16. Data shown includes streams, some topography, and personal names, dates, and acreage involved in the transfer of certain tracts to citizens. The plats are accompanied by eight volumes of manuscript field notes. RG 49: Headquarters Plats.
- 187. Exterior boundaries of townships in the "Old Seven Ranges."

A partial set (23 items) of manuscript plats showing the exterior township boundaries. 1 inch to  $\frac{1}{2}$  mile. Approximately 16 x 25. Textual information includes descriptions of the boundaries and boundary markers, and data on soil quality and vegetation types.

RG 49: Exterior Boundaries.

# PENNSYLVANIA

#### Various dates

- 188. A series of 13 published facsimiles of plats of private land grants in Pennsylvania from the Revolutionary and late colonial periods. Scales are not indicated on all sheets, but each includes a written or printed description of the land or of its survey:
  - Lands of the London Company (5,000-acre tract in Bucks County). Surveyed by Thomas Fairman. 15½ x 9½.

- (2). Coxburg Tract, belonging to Gabriel Cox (315½-acre tract in Nottingham Township, Washington County). 16 x 10. [Two dates shown: 1780 and 1785.] 15½ x 9½.
- (3). Several contiguous tracts belonging to the London Company, located in Chester County near the Newcastle County boundary, ca. 1736. 9½ x 15.
- (4). Tract belonging to Henry Goldny & Co. in Bucks County along the Delaware River "20 miles above the falls." [Undated.] Surveyed by Thomas Fairman. 12 x 14½.
- (5). Tract of the Pennsylvania Land Company, located in Lancaster County on Conestogoe Creek. Surveyed in 1760 by John Lukens. 9½ x 15.
- (6). Mt. Pleasant Tract in Washington County belonging to Benjamin Collins. 1785. 14½ x 10.
- (7). London Land Company tract on the Delaware River. [Second copy of item No. 1 in this series.]
- (8). Tract in Manallin Township, Fayette County belonging to John McCulloch. 1784. 15 x 10.
- (9). Tract in Manallin Township, Fayette County belonging to Bazil Brown. 1779. 16 x 9½.
- (10). Tract on Perqueaming Creek belonging to the London Land Company.
   [Undated.] Surveyed by Thomas Fairman. 18 x 14½.
- (11). London Land Company Tract located on an island in the Delaware River near the mouth of the Schuylkill. Surveyed by Thomas Fairman. 1709. 16½ x 14.
- (12). Society Tract, located on Elk River near Nottingham. 1763. 23½ × 16.
- (13). Tract belonging to John Estaugh & Co., located in Chester County on Conestogoe and Mill Creeks. Surveyed 1716-17 by Isaac Taylor. 23 x 19.

Ref. Coll.

## 1681

- 189. A Mapp of Ye Improved Part of Pensilvania in America, Divided Into Countyes, Townships and Lotts.
  - Surveyed by Thomas Holme. Annotation indicates the publication date was 1681. 1 inch to approx. 3 miles.  $21\frac{1}{2} \times 26$ . Shows townships and private estates in Bucks, Philadelphia, and Chester Counties. Inset: street plan of Philadelphia.

Ref. Coll.

#### 1755

190. Plan of the Battle of Braddock's Defeat, At the Beginning of the Action July 9th 1755. The form of the Ground drawn on the Spot by J. C. Gilleland. 1830.

> Engraved by G. W. Boynton, apparently for use as an illustrative plate in a book. 1 inch to approx. 130 feet. 9½ x 6. Ref. Coll.

1759

191. To the Honourable Thomas Penn and Richard Penn Esqr. True and Absolute Proprietaries & Governours of the Province of Pennsylvania & Counties of Newcastle Kent & Sussex on Delaware This Map of the improved Part of the Province of Pennsylvania. Is humbly dedicated by Nicholas Scull.

Undated printed facsimile of the original. 1 inch to 4 miles.  $34 \times 62$  (on 2 sheets). Shows generalized topography, roads, towns, forts, mines, and meeting houses in the eastern half of the colony. Ref. Coll.

## 1770

192. To the Honorable Thomas Penn and Richard Penn Esquires True and Absolute Proprietaries and Governors of the Province of Pennsylvania and the Territories thereunto belonging and to the Honorable John Penn Esquire Lieutenant-Governor of the same This Map of the Province of Pennsylvania Is humbly dedicated by their Most Obedient humble Servt. W. Scull.

Published facsimile of the original engraved by Henry Dawkins and published in 1770 by James Nevil. 1 inch to approx. 10 miles.  $23\frac{1}{2} \times 34$ .

Ref. Coll.

#### 1775

193. A Map of Pennsylvania Exhibiting not only the Improved Parts of that Province, but also its Extensive Frontiers: Laid down From Actual Surveys, and Chiefly From the late Map of W. Scull Published in 1770; And Humbly Inscribed to the Honourable Thomas Penn and Richard Penn Esquires, True and Absolute Proprietaries and Governours of the Province of Pennsylvania and the Territories thereunto belonging.

Published in 1775 by Sayer & Bennett, London. 1 inch to approx. 6 miles.  $28\frac{1}{2} \times 54$  (on 2 sheets). Shows topography, roads, towns, and forts.

RG 76: Ser. 30, Jefferys Atlas, No. 20.

 194. [Same as preceding entry.] Published facsimile of the map cited in entry 193. 28½ x 49. Ref. Coll.

#### Ca. 1776-78.

195. Plan for erecting Barracks & Stockade for Prisoners of War, after the Manner of those erected at Lancaster.

> Manuscript plan and views, by an unknown compiler, apparently showing the existing installation at Lancaster. 1 inch to approx. 50 feet.  $16 \times 12$ . Includes a description of the construction work.

RG 360: PCC, item 60.

# **17**78

196. Untitled map annotated "Battle of Germantown, Pa."

Published; apparently an illustrative plate from a book. 1 inch to approx. 1 1/3 miles.  $12 \times 9$ . Shows roads in the area north of Philadelphia with key to troop positions and other features.

Ref. Coll.

## 1786.

197. The above is a Draught of the Lot on which the pest Houses stand, situate on the late province, now State Island, Surveyed the 18th day of March 1786 in pursuance of an order of Council, dated the 10th of the same month, and found to contain Six Acres, three quarters and twenty five perches.

Manuscript copy of the original, dated 1804. Scale not indicated.  $13\frac{1}{2}$  x

15. A plat of a tract along the Delaware River, apparently in Philadelphia.RG 77: Dr. 118, sheet 57.

### **1790**

198. Presque Isle & Bay, at Erie, Penn., August 23d, 1790.

Manuscript tracing of a map drawn by Andrew Ellicott. Scale not indicated.  $12\frac{1}{2} \times 8$ .

RG 77: E113.

See also entries 2(11, 15, 16, 18, 25, 29, 31, 35-39, 44, 48), and 4(8-13).

## RHODE ISLAND

#### Ca. 1776

199. Untitled map of Narragansett Bay. Manuscript. Scale not indicated.
23 x 18. Shows roads and settlements and soundings in the bay. Annotation: "Copied from De Barre's Map, 1776."

RG 77: Dr. 26, sheet 1.

200. A Plan of Rhode Island formerly Aquedneck with the Parts Adjacent Survey'd and Drawn by Chas. Blaskowitz.

> Manuscript. 1 inch to 2,000 feet. 38 x 33. Shows topography, roads, settlements, and a few soundings in the bay. Inset: Plan of Newport with a key to the principal buildings, wharves, and streets. RG 77: C31.

#### 1777

201. A Topographical Chart of the Bay of Narraganset in the Province of New England, with all the isles contained therein, among which Rhode Island and Connonicut have been particularly Surveyed. Shewing the true position & bearings of the Banks, Shoals, Rocks, &c. as likewise the Soundings: To which have been added the several Works & Batteries raised by the Americans. Taken by Order of the Principal Farmers on Rhode Island. By Charles Blaskowitz.

> Printed version of a map cited in entry 199, varying slightly in coloring; published 1777 by William Faden, London. 1 inch to approx. 3/4 mile. 38 x 26. RG 77: U.S. 4.

1778

202. Untitled map showing positions of British and American Troops on Rhode Island in August, 1778.

> Published facsimile "Copied from the original in the possession of the Massachusetts Historical Society, 1883." 1 inch to approx. 4,000 feet. 21 x 24. Shows roads, fortifications, and troop positions and movements.

RG 77: Dr. 26, sheet 42.

203. A Map of Part of Rhode Island Showing the Positions of the American and British Armies at the Siege of Newport, and the subsequent Action on the 29th August 1778.

> Drawn by S. Lewis and engraved by Benjamin Jones for *Washington's Life* (author and publisher unknown). 1 inch to approx. 21/3 miles.  $17 \times 11$ . Shows towns, roads, fortifications, and positions of the opposing forces.

#### Ref. Coll.

See also entry 1(13).

#### SOUTH CAROLINA

#### Ca. 1685

204. A New Map of Carolina.

A printed facsimile of the original compiled by John Thornton, Robert Morden, and Philip Lea. 1 inch to approx. 25 miles.  $20\frac{1}{2} \times 16$ . Shows streams and settlements along the coast of South Carolina and southern North Carolina. Includes a list of settlement names. Inset: map of the mouths of the Ashley and Cooper Rivers.

Ref. Coll.

# 1704

205. A Plan of Charles Town from a survey of Edw[ar] d. Crisp in 1704.

Printed map engraved by James Akin; publisher not indicated. 1 inch to 660 feet. 9 x 11½. Includes key to prominent buildings.

RG 77: Dr. 64, sheet 4.

### Ca. 1775

206. A Map of North & South Carolina. Accurately copied from the old maps of James Cook,

Published in 1771, and of Henry Mouzon, in 1775.

Undated published map. 1 inch to approx. 17 miles.  $17\frac{1}{2} \times 22$ . Shows generalized topography, parishes, towns, Indian villages, and roads. Insets: plan of Beaufort, plan of Camden, plan of Charlestown [Charleston], and plan of Georgetown. Annotation: "Rec'd from Gen'l O. M. Poe with his letter of Dec 12 84."

RG 77: U.S. 409.

1775

207. An Accurate Map of North and South Carolina With Their Indian Frontiers, Shewing in a distinct manner all the Mountains, Rivers, Swamps, Marshes, Bays, Creeks, Harbours, Sandbanks and Soundings on the Coasts; with the Roads and Indian paths; as well as other Divisions of the Land In Both Provinces; the whole From Actual Surveys By Henry Mouzon and Others.

> Published in 1775 by Sayer & Bennett, London. 1 inch to approx. 9 miles. Shows counties, townships, forts, roads, and some offshore soundings. Insets: map of Port Royal Harbor and map of Charleston Harbor.

RG 76: Ser. 30, Jefferys Atlas, Nos. 23 and 24.

208. A Plan of the Publik Land belonging to Fort Johnson containing 89½ Acres High Land exclusive of the Fort, Surveyed at the request of the Commissioners of the Fortifications. June 29th 1775.

Manuscript. 1 inch to approx. 330 feet.  $12 \times 20$ . Shows Fort Johnson and the adjacent plot of land on the Ashley River.

RG 77: Dr. 118, sheet 86.

## 1776

209. An Exact Plan of Charles-Town-Bar and Harbour From an Actual Survey. With the Attack of Fort Sullivan on the 28th of June 1776. By His Majesty's Squadron. Commanded by Sir Peter Parker.

Manuscript tracing of the original published in 1776 by Sayer & Bennett, London. 1 inch to  $\frac{1}{2}$  mile. 20 x 28. Shows towns, forts, and soundings. A key identi-

fies the locations of ships and various structures. Annotation: "Copied by Z. B. Tower Jan 21, 1842." RG 77: Dr. 64, sheet 5.

1779

- 210. Fortifications of Charleston, S.C. 1779.
  - Manuscript. Scale not indicated. 14 x 11½. Shows fortifications and street plan of the city. Annotation: "Presented by Robt. Mills, Architect Public Buildings, Jan 1840."

RG 77: Dr. 64, sheet 6.

#### Ca. 1780

211. A Sketch of the Environs of Charlestown in South Carolina.

British map published ca. 1780. 1 inch to approx. 2 miles. 17 x 23. Shows roads, settlements, fortifications, and the positions of attacking British troops. A key locates and describes the fortifications and troop positions.

RG 77: I14.

#### 1780

212. A Sketch of the Operations Before Charlestown the Capital of South Carolina.

Printed facsimile of the original compiled under the command of Sir Henry Clinton and published in 1780. 1 inch to approx. 1,500 feet. 26½ x 20. Shows natural vegetation, farms, roads, and fortifications in the Charleston area. A key describes and locates fortifications and British ships and encampments.

RG 77: Dr. 64, sheet 77.

See also entries 1(14), 2(34), 4(4, 5, 5a, 7a, 24, 27, 29), and 70.

## 1785

213. Plan of Hutchinson's Island southside of Ashepoo River in the State of South Carolina. A manuscript map compiled in 1785 by John Diamond. 1 inch to 660 feet. 23½ x 29½. Shows croplands, woodlands, and the locations of various buildings on the March plantation on Hutchinson's Island.

RG 77: N67.

# VERMONT

## 1789

214. A Topographical Map of the State of Vermont, from actual Survey. Most humbly Dedicated To his Excellency Thomas Chittenden Esqr. Governor and Commander in Chief; the Honorable the Council, and the Honorable the Representatives of said State; by their Most Obedient and Devoted Humble Servant William Blodget,

> Engraved and printed in 1789 by Amos Doolittle, New Haven, Conn. 1 inch to approx. 4<sup>1</sup>/<sub>2</sub> miles. 39 x 30<sup>1</sup>/<sub>2</sub>. Shows topography, roads, towns, forts, meetinghouses, mills, and ironworks.

RG 77: U.S. 107.

## VIRGINIA

#### 1607

215. Captain John Smith's Map of Virginia, 1607. Facsimile of the original, published by N. Peters, Washington, D.C. 1 inch to approx. 15 miles. 18½ x 22½. Shows streams and Indian villages. RG 77: Dr. 150, sheet 1.

216. [Same as preceding entry.]

A larger copy of the John Smith map facsimile described in entry 215, publisher unidentified. 1 inch to approx. 4 miles.  $25 \times 31$ <sup>1/2</sup>.

Ref. Coll.

### 1779

217. A Plan of the Barracks for the Convention Troops in Virginia 1779.

Manuscript. 1 inch to approx. 130 feet.  $12\frac{1}{2} \times 16$ . Includes a key to the various barracks buildings.

RG 360: PCC, item 173, vol. 1.

#### 1781

218. Plan of the Attacks of York[town] in Virginia by the Allied Armies of America and France Commanded by his Excellency General Washington his Excellency the Count [de] Rochambeau Commanding the French Army.

Manuscript. Compiled in 1781 by Jean-Baptiste Gouvion. 1 inch to approx. 400 feet.  $37 \times 28$ . Shows topography, roads, and fortifications around York-

town and Gloucester. Included is a brief chronology of the siege.

# RG 360.

219. A Plan of the Posts of York[town] and Gloucester in the Province of Virginia Established by His Majesty's Army under the Command of Lieut. General Earl Cornwallis together with the Attacks and Operations of the American and French Forces Commanded by General Washington and the Count of Rochambeau which Terminated in the Surrender of the Said Posts and Army on the 17th of October 1781. Surveyed by Capt. Fage of The Royal Artillery.

> Manuscript tracing of the original published in 1782 in London. 1 inch to 500 feet. 27½ x 41. Shows fortifications and positions of the opposing naval vessels. Annotation: Copied from the original Feby 10th 1840. by J. G. Bruff." Inset: small-scale map of area covered by main map.

RG 75: CA 421.

See also entries 1(15), 2(2-9, 13, 18, 19, 21, 32, 33, 35, 39, 41, 45, 47, 48), and 4(24, 28, 29a, 30, 30a, 33-35).

# 1783

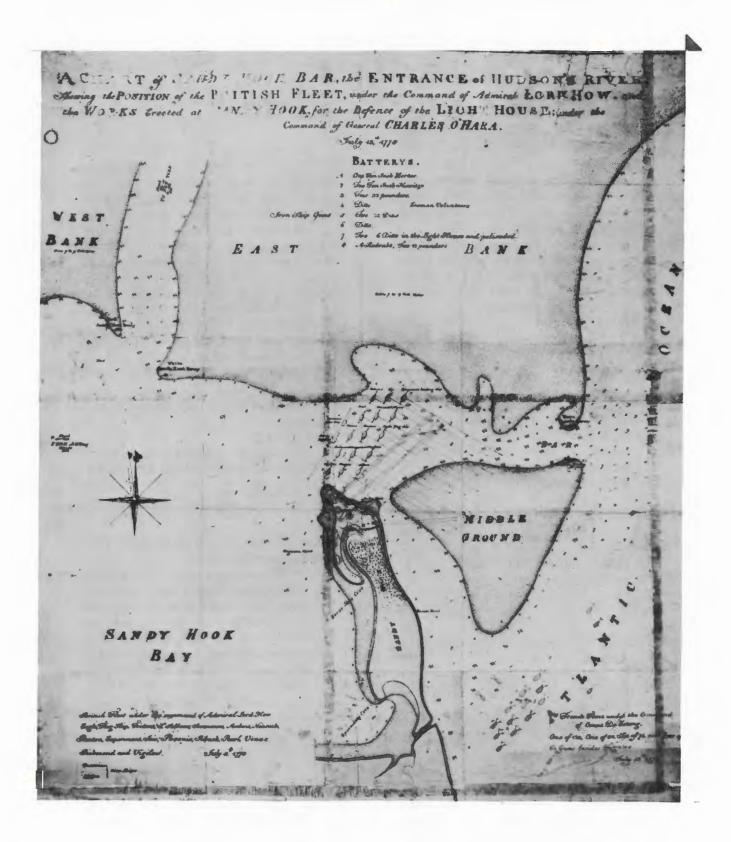
- 220. Plan of the Siege of York Town by the allied French & American Armies.
  - Manuscript with annotation, "copied from Faden's Map," apparently during the Civil War. 1 inch to 1,500 feet. 15½ x 20. Shows topography, roads, and fortifications of the opposing forces around Yorktown. Legend compares the Revolutionary War lines with those in the same area during the Civil War. Annotation on reverse: "Presented to the Bureau by General Barnard, Corps of Engrs, May, 1875."

RG 77: G254.

221. Plan of the Siege of York Town in Virginia.

Photocopy of original published in 1787; compiler and publisher unidentified. 1 inch to approx. 1,500 feet. 13 x 14. Shows topography, roads, military camps, and fortified lines around Yorktown and Gloucester Point.

RG 77: WDMC, Va. No. 181.



Sandy Hook, N.J., 1778. Filed in the Records of the Office of the Chief of Engineers, Record Group 77, and described in entry 139.

# Index

This list is indexed by entry numbers. The index consists chiefly of the names of Colonies and States, towns, forts, rivers, lakes, and harbors and of explorers, surveyors, mapmakers, engravers, publishers, and military and political figures who were in some way connected with the histories of specific maps. Subnumbers appearing in parentheses refer to maps in the five atlases described in part I or to the series of maps in part III under entry 188.

Abercrombie, James, Gen., 149, 150 Abert, J. J., Col., 156 Abert, S. T., 183 Adams, John, 1(18) Akin, James, 205 Alabama, 8, 42 Alexander, William (Lord Stirling), 177 Alexandria, Va., 2(19, 45) Allegheny and Monongahela Rivers, junction of, 25 Almon, J., 59 Amboy, N.J., 60 Amelia Harbor, Fla., 95 Amherst, Jeffery, Maj. Gen., 151, 152 Annapolis, Md., 2(45); harbor, 17 Aquedneck, R.I., 200 Arnold, Benedict, Gen., 53, 54 Ashepoo River, S.C., 213 Ashley River, 204, 208 Augusta, Ga., 113 Baffin Bay, 74 Banckes, Gerard, 156 Bancroft, George, 148, 149 Barbados, 2(1) Barnard, [John G.], Gen., 220 Barres, J[oseph]. F. W. Des, 124, 126, 127, 199 Bartlett & Welford, 4 Baton Rouge, La., 120 Baum, Lieutenant Colonel, 4(16) Bauman, Sebastian, 2(41) Baxter, James P., 121, 122 Bayagoulas, La., 116 Beaufort, S.C., 206 Beaufort Inlet, N.C., 181 Bedlow's Island, N.Y., 156 Belhaven. See Alexandria, Va. Bell, Peter, 47 Bellin, Nicolas, 41, 117

Bemis Heights, N.Y., 4(18). See also Saratoga, N.Y. Benjehova Bluff, Ga., 108 Bennington, Vt., 4(16) Berkeley Springs, W. Va., 2(10) Bew, John, 76, 105 Billingsport, N.J., 132, 133 Biloxi, Miss., 48 Blainey, Jacob, 95 Blanchard, Colonel, 1(7) Blaskowitz, Charles, 128, 129, 200, 201 Blodget, William, 214 Bolton, S., 23 Bonnecamps, Pere, Rev., 20 Boston, Mass., 2(12, 40, 42), 3(4), 4(2, 2a), 50, 125-127 Bouquet, Henry, Col., 39 Bowen, Emanuel, 40, 42 Bowles, Carrington, 47 Bowles, Thomas and John, 15, 16 Boynton, G. W., 190 Braddock, Edward, Gen., 2(29, 35), 190 Braemus Heights. See Bemis Heights, N.Y. Brahm, William De, 70, 108, 110 Brandywine, Pa., 2(15, 37), 3(10), 4(9) Brassier, William, 151, 152 Bridges Creek. See Wakefield, Va. Briones, Joseph, Capt., 119 Brooklyn, N.Y., 2(36) Broom, James, 2(15) Brown, Bazil, 188(9) Browne, Montfort, 120 Bruce, Normand, 2(25) Bruff, J. G., 219 Brunswick, N.C., 181 Bryan, Hugh, 70 Bucks County, Pa. See Henry Goldny & Co., London Land Co. Bull, William, 70

## INDEX

Bunker's Hill, Mass., 4(1) Burgoyne, John, Lt. Gen., 4(14, 17-19), 174 Burrell's Ferry, Va., 4(29)

California, coast of, 51, 69; Gulf of, 64 Cambridge, Mass., 2(12, 42) Camden, S.C., 3(15), 4(26), 206. See also Hobkirk's Hill, S.C. Campbell, ,180 Campbell, Archibald, Lt. Col., 113 Campbell, John, Maj. Gen., 99-101 Canada, 17, 75; map of southern, 28. See also North America, map of Cape Fear River Bar, 180; harbor, 181, 182 Carillon, See Fort Ticonderoga, N.Y. Carleton, Osgood, 126 Cartagena, Colombia, 15 Carver, Johathan, 67, 73 Cary, John, 72 Casco Bay Fort, Maine, 121, 122 Champlain, Lake, 26, 147, 151, 152 Chapman, Isaac A., 174 Charleston, S.C., 3(14), 4(4, 7a, 25), 16, 205, 206, 210-212; harbor, 207, 209 Charlevoix, P. de, 117 Chesapeake & Ohio Canal. See Patowmack Co. Chesapeake Bay, 1(2), 4(33)Chester, Peter, 120 Chester, Pa., 4(11) Chester County, Pa. See John Estaugh & Co., London Land Co. Chittenden, Thomas, 214 Choctawhatchee Bay, 48 Churchman, John, 1(2) Clinton, Sir Henry, 4(8, 20), 212 Clymer, George, 132 Cockspur Island, Ga., 110 Collins, Benjamin, 188(6) Connecticut, 1(1), 26, 50, 201. See also Groton, New England, New London, Newgate Prison, Simsbury Mines Connecticut River, 29 Cook, James, 206 Cooper River, 204 Cornwallis, Charles, Maj. Gen., 3(16), 4(24, 33), 219 Cowpen Creek, Fla., 99 Coxburg Tract, Pa., 188(2) Crawford, William, 2(23) Crisp, Edward, 205 Croton River, 167, 168

Crown Point, N.Y., 147, 151, 152 Cumberland, Md., 2(11, 12)

d'Anville, Jean Baptiste, 22, 23, 47, 52 Dawkins, Henry, 192 De Brahm, William, 70, 108, 110 Delaware, 1(2, 15), 2(30), 4(24), 21, 26, 191. See also Wilmington Delaware Bay, 27, 57 Delaware River, 2(16), 3(9), 4(11), 57, 84, 188(7, 11) Dewhurst, W. W., 103, 104 DeWit, F., 5(5) DeWitt, Simeon, 179 Diamond, John, 213 District of Columbia, 2(46, 48), 86, 87 Doolittle, Amos, 214 Duncan, Alexander, 120 Dunn, Samuel, 73 Durnford, Elias, 120 Ebenezer, Ga., 113 Elizabethtown, N.J., 4(22) Elk River, 188(12) Ellicott, Andrew, 198 Elliot, R. E., 109 Erie, Lake, 20, 25, 26, 68 Erie, Pa., 198 Erskine, Robert, 2(14) Escambia River, 94 Esnaut. & Rapilly, 80 Eustis, A. L., Lt., 48 Evans, Lewis, 21, 26, 59 Faden, William, 4(1-36), 48, 57, 70, 77, 98, 112, 113, 125, 128, 138, 141, 163, 175, 176, 201, 220 Fage, Captain, 219 Fairman, G., 174 Fairman, Thomas, 188(1, 4, 7, 10, 11) Falmouth Neck, Maine, 123 Fayette County, Pa., 188(8,9) Ferry Farm. See Rappahannock Farm, Va. Fisher, Joshua, 27, 57 Florida, 37, 38, 40-42, 48, 56, 65, 89, 93, 95-98, 106, 107. See also Amelia Harbor; Escambia River; Forts Charlotte, George, and San Marcos; Pensacola; Perdido Bay; Saint Augustine Floyd, John, 2(23)Flury, L., 173 Fora, Nicolas de la, 44

#### 44

INDEX

Forbes, John, Gen., 2(29) Fort Carillon. See Fort Ticonderoga, N.Y. Fort Chambly, 61 Fort Charlotte, Fla., 102 Fort Chartres, 43 Fort Clinton, N.Y., 4(20), 172 Fort Cumberland. See Cumberland, Md. Fort Du Quesne (Pittsburgh), Pa., 24. See also Fort Pitt Fort Edward, 61, 147 Fort George, Fla., 100, 101 Fort George, N.Y., 142 Fort Harmar, Ohio, 184, 185 Fort Independence, N.Y., 160 Fort Johnson, S.C., 208 Fort Knyphausen. See Fort Washington, N.Y. Fort LeBoeuf, Pa., 2(11, 29), 3(1) Fort Loudoun, Va., 2(13) Fort Mifflin, Pa., 2(16), 4(11) Fort Montgomery, N.Y., 4(20), 172 Fort Moultrie, S.C. See Fort Sullivan, S.C. Fort Pitt, 39. See also Fort Du Quesne Fort Pulaski, Ga., 110 Fort San Marcos, Fla., 106, 107 Fort Sandusky, Ohio, 6 Fort Schuyler, N.Y., 173. See also Fort Stanwix, N.Y. Fort Stanwix, N.Y., 45. See also Fort Schuyler, N.Y. Fort Sullivan, S.C., 4(4, 5a, 7a), 209 Fort Ticonderoga, N.Y., 147, 149, 150 Fort Washington, N.Y., 3(5), 4(6), 169-171 Fort William Henry, N.Y., 147, 148 Four Mile Run, Va., 2(21) Frankfort, \_\_\_\_, 5(2) Franklin, Ben, 1(17), 35 Frazer, Simon, Brig. Gen., 4(15) Fredericksburg, Va., 2(9, 47) Frogs Point, N.Y., 167, 168 Fry, Joshua, 55

Galvez, Bernard de, 119 Gansevoort, Peter, Col., 173 Gascoigne, John, Capt., 70 Gates, Horatio, Gen., 174 Gauld, G., 48 George, Lake, 66, 147, 151, 152, 157 Georgetown, S.C., 206 Georgial, 1(3), 2(34), 40, 70, 110, 111, 113. See also Cockspur Island, Mount Proscer, Savannah, and Savannah River Germantown, Pa., 2(37), 3(11), 4(13), 196 Gilleland, J. C., 190 Gloucester Point, Va., 3(17), 4(33, 35), 218, 219, 221 Gouvion, Jean-Baptiste, 218 Governor's Island, 154 Grant, James, 128 Grasse, Admiral de, 4(33)Great Falls, Va., 2(46) Great Kanawha River, W. Va., 2(23, 24) Great Lakes, 7. See also names of individual lakes Green, John (Bradock Mead), 50 Greenland, 23 Greenwich, N.Y., 153 Grey, Charles, Maj. Gen., 4(10) Gridley, Richard, 81 Griffith, Dennis, 1(4) Groton, Conn., 81 Guildford Courthouse, N.C., 4(26)

Halifax, Earl of, 29-35 Hamburgh, D.C., 86, 87 Hancock's House, 4(31) Hand, Edward, Gen., 2(18) Harpers Ferry, W. Va., 2(22) Hasson, A. R., 84 Havana, Cuba, 15 Haverstraw Bay, N.Y., 177 Haye, Guillaume de la, 22 Hazzen, Richard, 18 Heldring, Henry, 100, 101, 160 Henry Goldny & Co., 188(4) Hillegas, Michael, 132 Hills, Lieutenant, 141 Hills, J., 4(13) Hobkirk's Hill, S.C., 4(27) Holland, Samuel, Maj., 58, 60, 62, 126, 128 Holme, Thomas, 189 Horicon, Lake, 149 Hossabaw, Ga., 108 Howe, Lord Richard, Adm., 139, 140 Howe, William, Maj. Gen., 4(1, 8, 9, 12) Huberton, Vt., 4(15) Hudson's Bay, 23, 29-36, 74 Hudson highlands, 2(37)Hudson River, 2(38, 39), 3(5, 18), 4(17-19), 61-63, 153, 158, 159, 161, 172, 177; mouth of, 60, 139; Valley, 168 Huron, Lake, 14, 68 Hutchins, Thomas, 39, 68, 71, 94, 186 Hutchinson's Island, S.C., 213



## INDEX

Illinois country, 26 Illinois River, 43, 68 Indian tribes, location of in eastern United States, 12, 13, 26

Jackson, Captain, 151, 152 James, Thomas, 4(5a) James River, 4(33) Jay, John, 1(6) Jefferson, Peter, 1(15), 55 Jefferson, Thomas, 1(15), 80 Jefferys, Thomas, 5(8), 11, 28, 50, 56, 80, 97, 150. *See also* Sayer & Jefferys Jefferys & Faden, 154 John Estaugh & Co., 188(13) Johnson, Guy, 155 Johnson, Sir Will, 45 Jones, Benjamin, 167, 203

Kamtschatka Peninsula, 51 Kent County, Del., 191 Kentucky, 1(16), 2(48), 71 Kingsbridge, N.Y., 4(32a), 159, 160 Kingston, N.Y., 178 Kitchin, Thomas, 29-36, 46, 154 Knapton, John and Paul, 23 Knyphausen, Wilhelm von, Lt. Gen., 4(22), 171

Labrador, 23, 29-36 Lafayette, [Marquis de], 3(16) Lake of the Woods, 7 Lancaster, Pa., 195 Lancaster County, Pa. See Pennsylvania Land Co. Lancaster Plantation, Ga., 111 Langdon, John, Rev., 1(7) Lawrence, William, 130 Lea, Philip, 204 Lee, [Gen. Charles], 3(8) Lewis, Samuel, 2(23), 167, 203 Lindstrom, Peter, 84, 85 Little Kanawha River, W. Va., 2(22, 24) Lodge, John, 76, 105 London Land Co., 188(1, 3, 7, 10, 11) Long Island, N.Y., 3(6), 164 Lotter, Matthew Albert, 66 Louis, Duke of Orleans, 23 Louisiana, 8-10, 17, 22, 28, 41, 48, 56, 75, 119. See also New Orleans; Pontchartrain, Lake Lukens, John, 188(5)

Macomb, Alexander, Maj. Gen., 112, 125 Maerschalk, Fran, 129 Maine, 1(6), 53, 54. See also Casco Bay Fort, Falmouth Neck, Penobscot Bay, Penobscot River Manhattan Island, 154, 164, 166, 168 Manning, C. C., 121 Mansfield, J. K. F., 110 Martelaer's Rock, N.Y., 158, 161, 162 Maryland, 1(4, 15), 2(25, 30, 48), 3(21), 4(24), 16, 26, 55, 68. See also Annapolis, Cumberland Maryland Historical Society, 27 Massachusetts, 1(5, 6), 18, 50. See also Boston, Bunker's Hill, Cambridge, New England McCulloch, 188(8) Mead, Bradock. See Green, John Merrill, Wm. L., Lt. Col., 20 Mexico, 44; Gulf of, 15, 118. See also Mexico City; North America, map of; Veracruz Mexico City, Mex., 15 Michigan, Lake, 14, 68 Miller, Hunter, 29, 35 Mills, Robert, 210 Mississippi, 7-10, 17, 42, 80 Mississippi River, 7, 41, 43, 68, 80, 114-116, 118, 120; mouth of, 17; Valley, 2(25) Mitchell, John, 1(6), 1(17), 29-36 Mobile River, mouth of, 17 Moll, Herman, 15-17, 19 Monmouth Courthouse, N.J., 2(38, 40), 3(12), 4(36) Montresor, John, Capt., 63, 125 Moore, Sir Henry, 154 Moore, Stephen, 179 Morden, Robert, 204 Morristown, N.J., 2(36, 37, 44) Mortimer, Frank H., 8-10, 41, 114-116 Moseley, Edward, 180, 181 Mott, Samuel, 82-83 Mount Pleasant Tract, Pa., 188(6) Mount Proscer, Ga., 109 Mount Vernon, Va., 2(2-7, 32) Mouzon, Henry, 206, 207 Mowatt,\_\_\_\_, 123 Mulligan, J. W., 34 Muskingum River, 39, 184 Narragansett Bay, 1(13), 199, 201 Nevil, James, 192 New Albion, 51 New Casco Fort, Main. See Casco Bay Fort New England, 1(5), 2(26), 16, 19, 50, 58, 59, 201 New France, 17

46

- New Hampshire, 1(17), 18, 50, 53, 128. See also New England
- New Jersey, 1(8), 2(14, 28), 3(8), 4(7, 8), 16, 19, 21, 26, 60-62, 66, 71, 130, 132, 134, 135, 138, 141, 163. See also Amboy, Billingsport, Elizabethtown, Monmouth Courthouse, Morristown, Perth Amboy, Princeton, Quintin's Bridge, Sandy Hook, Trenton
- New London, Conn., 81, 82
- New Orleans, La., 114-118
- New Scotland. See Nova Scotia
- New Windsor, N.Y., 2(44)
- New York, 1(9), 2(27, 48), 3(8), 4(6), 16, 19, 21, 26, 53, 58, 60-63, 66, 154, 155, 158, 163, 175-177. See also Bedlow's Island; Bemis Heights; Brooklyn; Crown Point; Forts Clinton, George, Independence, Montgomery, Schuyler, Stanwix, Ticonderoga, Washington, and William Henry; Haverstraw Bay; Kingsbridge; Kingston; Lakes Champlain, George, and Horicon; Long Island; Martelaer's Rock; New Windsor; New York City; Newburgh; Niagara River; Saratoga; Stillwater; Stony Point; Verplanck's Point; White Plains
- New York Bay, 130; Island, 169-171
- New York City, N.Y., 1(18), 2(43), 3(5, 18), 60-63, 143, 146, 153, 154, 156, 164; evacuation of, 166
- Newburgh, N.Y., 2(44), 177
- Newcastle County, Del., 191
- Newfoundland, 16, 58, 75
- Newgate Prison, Conn., 83
- Newport, R.I., 200, 203
- Nexttobethell, Ga., 108
- Niagara Falls, 16; River, 145
- Noble, William, 108. See also William Brahm
- Norman, William, 126
- North America, map of, 5(1-8), 11, 16, 17, 23, 47, 51, 52, 59, 64, 65, 67, 74, 76; British and French dominions, 1(6), 36-38, 75; British Empire, 46; Middle British Colonies, 26, 59; Spanish territories, 75
- North Carolina, 1(10, 11), 2(34), 4(24), 16, 55, 68, 181-183, 204, 206, 207. See also Beaufort Inlet, Brunswick, Cape Fear River, Guildford Courthouse, Ocracoke Inlet

North River, 177

Nova Scotia, 16, 58, 75, 78 Nova Suecia, 84

Ocracoke Inlet, N.C., 181 Ogechee River, Ga., 109, 111 O'Hara, Charles, Gen., 139, 140

- Ohio, 2(31, 48), 6, 39, 59, 71. See also Forts Harmar and Sandusky
  Ohio River, 2(24), 39, 49, 68, 184
- Ohio Valley, 20, 45
- Old Seven Ranges, Ohio, 186, 187
- Ontario, Lake, 20, 26
- Ortelius, Abraham, 5(2)
- Osborne, T., 40
- Osburns, Va., 4(30)
- Ourangabena Lake, 29
- Page, Lieutenant, 4(2), 125
- Parker, Peter, Commodore, 4(5, 5a, 7a), 209
- Patowmack Co., 2(46)
- Paul, Margaret, 132
- Pawpaw, W. Va., 2(21)
- Pazzi, Giuseppe, 92
- Pease, R. H., 172
- Pelham, Thomas Hollis, Duke, 182
- Penn, John, 192
- Penn, Richard, 191-194
- Penn, Thomas, 191-194
- Pennsylvania, 1(12, 15), 2(25, 29, 48), 3(8), 4(8), 16, 19, 21, 26, 55, 60, 62, 66, 68, 71, 188, 189, 191-194. See also Brandywine; Chester; Coxburg Tract; Erie; Fayette County; Forts Du Quesne, LeBoeuf, and Mifflin; Germantown; Henry Goldny & Co.; John Estaugh & Co.; Lancaster; London Land Co.; Pennsylvania Land Co.; Philadelphia; Society Tract; Trudruffin; Valley Forge; White Horse Tavern
- Pennsylvania Land Co., 188(5)
- Penobscot Bay, 124; River, 124
- Pensacola, Fla., 98-100, 102
- Percy, Hugh, Sir, 4(6), 171
- Perdido Bay, Fla., 99
- Perth Amboy, N.J., 146
- Peters, N., 215
- Petersburg, Va., 4(28)
- Philadelphia, Pa., 2(16, 44), 4(11, 12), 19, 57, 189, 196, 197
- Phillips, Major General, 4(28)
- Pine Grove. See Rappahannock Farm, Va.
- Plummer, Fred G., 11
- Poe, O. M., Gen., 206
- Pontchartrain, Lake, 119
- Pope's Creek, 2(8)
- Popple, [Henry], 146
- Port Royal, S.C., 207
- Porter, Peter A., 145
- Porto Bello, Panama, 15

#### 48

## INDEX

Portsmouth, Maine, 19 Post Routes, 19 Potomac River, 2(5.8, 21.22) Pownall, Thomas, 58-60, 64, 65, 74 Presque Isle, Pa., 198 Prevost, Augustin, Maj. Gen., 4(23), 112 Princeton, N.J., 2(36), 134, 136, 137 Prince William Sound, Alaska. 69 Ptolemaens, [Claudius], 5(1) Providence, R.I., 1(13) Purcell, Joseph, 94-96, 98, 99, 103 Purchas, [Samuel], 5(4) Quebec, Canada, 4(3), 53, 54; Province, 58, 60, 62, 66 Quintin's Bridge, N.J., 4(32) Rahl, Colonel, 134 Rainy River, 7 Rappahannock Farm, Va., 2(9) Raritan Bay, N.Y., 62, 63, 143, 153 Ratzer, B[ernard], 154, 163 Read, James, 111 Redknap, J., 121, 122 Reedy Island, 27 Rhode Island, 1(13), 26, 50, 199-203. See also Narragansett Bay, New England, Newport Richardson, William, 46 Richmond, Va., 4(29a) Riedesel, F. von, Maj. Gen., 4(15) Roberdeau, Isaac, Maj., 181 Robert Clarke & Co., 39 Rochambeau, Count [de], 218, 219 Romans, Bernard, 1(1, 3), 158 Rosenthal, L. N., 42 Ross, Lieutenant, 43 Russell,\_\_\_\_, 79 Russell, W. T., Capt., 106 Saint Augustine, Fla., 15, 88-90, 91-93, 96-98, 103-106 Saint John, N.Y., 151, 152 Saint Katharines, 108 Saint Lawrence Valley, 20 San Francisco Bay, 68 San Marcos, 106, 107 Sandy Hook, N.Y., 61-63 Sandy Hook Bar, N.J., 129, 139-141 Saratoga, N.Y., 4(19), 174 Sasquesehanok, 17 Sauthier, Claude Joseph, 61, 66, 163, 171, 175, 176

Savannah, Ga., 4(23), 108, 112 Savannah River, 108, 113 Savery, Samuel, 111 Saxe Weimar, Duke of, 160 Sayberry Island, 161 Sayer, Robert, 43, 56 Sayer & Bennett, 51, 52, 58, 60, 64, 65, 73, 75, 151, 152, 193, 194, 207, 209 Sayer & Jefferys, 55, 150 Schuylkill, mouth of, 188(11) Scull, Nicholas, 191 Scull, W., 192-194 Seale, R. W., 23, 47 Senex, John, 5(6) Serpent River, Ga., 108 Shallus, Francis, 53 Shenandoah National Park, Va., 3(22) Shenandoah Valley, Va., 3(19, 20) Simsbury Mines, Conn., 83 Smith, George G., 148, 149 Smith, John, Capt., 215, 216 Smith, Rae, 177 Society Tract, Pa., 188(12) Sorel River, 61 South Carolina, 1(10, 14), 2(34), 4(24), 16, 40, 70, 204, 206, 207, 213. See also Camden, Charleston, Forts Johnson and Sullivan, Hobkirk's Hill, Hutchinson's Island Spencer's Ordinary, Va., 4(30a) Sproule, George, 128 Stedman, Charles, 170 Steuben, von, Major General, 4(28) Stevens, B. F., 33, 110 Stillwater, N.Y., 4(17, 18). See also Saratoga, N.Y. Stirling, Lord. See Alexander, William Stone Bluff, Ga., 108 Stony Point, N.Y., 2(17), 3(13), 4(21), 144 Stuart, John, 49, 70, 98 Sullivan, [Gen. John], 3(8) Sullivan's Island. See Fort Sullivan, S.C. Superior Lake, 14 Susquehanna River, 2(18) Sussex County, Del., 191 Swenska River, 84 Tanner, H. S., 131 Tarleton, [Banastre], 3(16) Taylor, Isaac, 188(13)

Tennessee, 1(11)

Thomson, Claud, 109

Thornton, John, 204

Ticonderoga. See Fort Ticonderoga, N.Y. Top Sail Inlet, N.C., 181 Tour, Brion de la, 80 Tower, Z. B., 209 Trenton, N.J., 2(36), 3(9), 131, 134, 136 Trudruffin, Pa., 4(10) Trumbull, John, 2(40) Tryon, William, Maj. Gen., 155, 163, 175, 176 Turner, James, 59

- United States of America, 1(17, 19), 2(50), 72, 73, 77-80; gulf coast, 41, 48; northeastern and north-central, 28; southwestern, 44; west coast, 11 Urrutia, Jose, 44
- Valentine, D. T., 171
- Valley Forge, Pa., 2(37, 38)
- Vancouver, George, 11
- Vandalia, proposed State of, 49, 71
- Vaughan, Samuel, 2(7)
- Veracruz, Mex., 15
- Vermont, 18, 214. See also Bennington, Huberton, Walmscock
- Verplanck's Point, N.Y., 2(17)
- Virginia, 1(15, 16), 2(33, 48), 3(16, 21, 22), 4(24), 16, 26, 55, 68, 215, 216, 219; barracks for Convention troops in, 217. See also Alexandria, Four Mile Run, Fredericksburg, Gloucester, Great Falls, Mount Vernon, Osburns, Petersburg, Rappahannock Farm, Richmond, Shenandoah National Park, Shenandoah Valley, Spencer's Ordinary, Wakefield, Williamsburg, Winchester, Yorktown

Virtue, Emmins, & Co., 177

Wailes, B. L. C., 42 Wakefield, Va., 2(8)

Wallis, John, 78 Walmscock, Vt., 4(16) Washington, George, 1(18), 2(1-50), 3(1-22), 4(7, 13, 33), 25, 81, 134, 159, 167, 177, 218, 219 Washington, Lawrence, 2(3) Waterford, P., 12(11) Wayne, Anthony, Gen., 3(13), 4(21) Wayne, C. P., 53, 167 Weatherby, Benjamin, 132 Webster, Daniel, 34 Wells, Edward, 5(7) West Indies, 15, 46, 51, 64, 74 West Point, N.Y., 3(18), 158, 161, 162, 179 West Virginia, 1(15), 2(25, 31, 48), 3(21). See also Berkeley Springs, Great Kanawha River, Harpers Ferry, Little Kanawha River, Pawpaw Westmoreland County, Va., 2(8) Wharton, Samuel, 71 Wheeler, George M., Capt., 5(1-8) Wheeler, Thomas, 128 White Horse Tavern, Pa., 4(10) White Plains, N.Y., 2(36), 3(7), 165-168 Wilkinson, James, 134, 137 Williamsburg, Va., 2(47) Wilmington, Del., 85 Wimble, James, 182, 183 Winchester, Va., 2(13) World, map of, showing George Washington memorials, 2(49) Wright, H. G., 95 Wright, Thomas, 128 Yeager, J., 54, 168 York River, 4(33)

Yorktown, Va., 2(39, 41), 3(17), 4(33-35), 218, 221

Zaltieri, [Bolognino], 5(3), 11

Yules, D. L., 95

